
Stretton Neighbourhood Development Plan 2014 - 2031





tretton Parish Council

Produced with the help of



Table of Contents

Chapter	Page Number
Executive Summary	5
1.0 Introduction and Background	6
2.0 Planning Policy Context	8
3.0 Historical Development	9
4.0 Stretton Today	11
5.0 Vision and Objectives	13
6.0 Stretton Neighbourhood Plan Planning Policies	15
7.0 Monitoring and Review	41

Appendices

Appendix I	National Planning Policy Framework	42
Appendix II	National Planning Practice Guidance -	43
	Neighbourhood Planning 2014	
Appendix III	East Staffordshire Local Plan – Relevant Policies	44
Appendix IV	Local Heritage Buildings/Structures List	50
Appendix V	Parish Walks	51
Appendix VI	Outdoor Sports/Recreational Facilities	
	Open Space Land Ownership	55
Appendix VII	Bibliography	56
Appendix VIII	Larger Scale Maps	58

Page Number

Table 1 –Stretton 1961-2011	10
Table 2 -Protected Community Facilities	33

Tables and Plans

Map 1 – Formal Designation Area for Stretton Neighbourhood Plan	59
Map 2 - Location and Boundary of Stretton Parish	60
Map 3 - Areas of Identified Protected Open Space in Stretton Neighbourhood Plan	61
Map 4 – Historic Environment Character Zones	62
Map 5 – Identified Wildlife Corridors and Stepping Stones	63
Map 6 – Strategic Flood Risk Assessment 2008, Level 1, Burton-upon-Trent	64
Map 7 – Strategic Flood Risk Assessment 2008, Level 1, Rolleston on Dove	65
Map 8 – Staffordshire Historic Environmental Record	66
Map 9 – Built Heritage, Statutorily Listed Heritage Assets	67
Map 10 – Stretton Parish Walks	68
Map 11 – Outdoor Sports, Recreation Facilities and Open Space	69

Executive Summary

In 2011 Stretton Parish Council made the decision to prepare a Neighbourhood Plan. Neighbourhood Plans set out local planning policies to help determine planning applications for new development and set out a vision for the future of that area. Policies and site allocations in Neighbourhood Plans have to be in "general conformity" with the strategic policies in the local authority's Local Plan and must take account of the National Planning Policy Framework.

Stretton Draft Neighbourhood Plan was published for consultation for 6 weeks from 14th April 2014 to 23rd May 2014. The responses to the published Draft Plan have been carefully considered by the Parish Council and Steering Group and have been used to inform the content of the Submission Plan.

The Submission Plan 2014 was checked and published for a 7 week consultation by East Staffordshire Borough Council from 8th December 2014 to 26th January 2015. An Independent Examination was undertaken by Alyson Linnegar in February 2015.

Stretton Parish Council and Steering Group did not consider some of the recommendations made by the Independent Examiner to be in the best interests of the Stretton Neighbourhood Plan or the designated area; and have, with the assistance of East Staffordshire Borough Council, incorporated many of the recommendations and reworked some of the others.

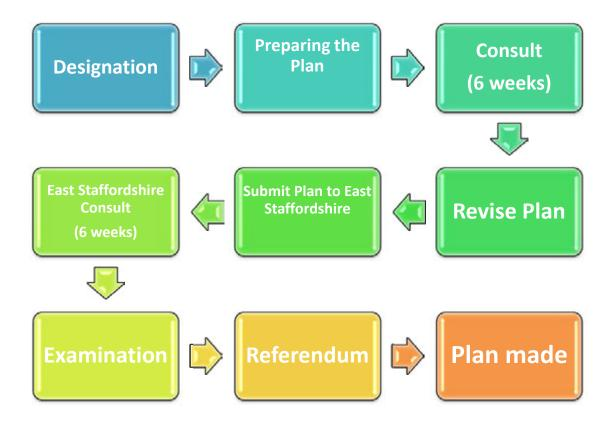
The Submission Plan 2015 is now published for a further 6 weeks consultation by East Staffordshire Borough Council before it is considered by another Independent Examiner, modified and subjected to a Referendum. The Plan will then be used to guide decisions on planning applications in the area alongside the Local Plan and National Planning Policy (NPPF).

Stretton Draft Neighbourhood Plan Policies

Policy S1 Development In The Countryside Policy S2 Protecting Landscape Character Policy S3 Protection and Enhancement of Local Wildlife Policy S4 Wildlife Corridors and Stepping Stones Policy S5 Signage and Street Furniture Policy S6 Flooding Policy S7 Protecting Archaeology in Stretton Policy S8 Locally Important Heritage Policy S9 Protection of Local Facilities Policy S10 Local Employment Policy S11 Outdoor Sports, Recreation Facilities and Open Space Policy S12 Burial Ground Provision Policy S13 Local Economic Facilities Policy S14 New Communications Technology

1.0 Introduction and Background

- 1.1 The Government has recently introduced substantial changes to the planning system in Britain. As part of these changes, under the Localism Act 2012, Parish Councils and other bodies have been given the power to prepare Neighbourhood Plans for their local areas.
- 1.2 Neighbourhood Plans set out planning policies to help determine planning applications for new development and as statutory planning documents form part of the "Development Plan". Policies and site allocations in Neighbourhood Plans have to be in general conformity with the local authority's Development Plan and must take account of the National Planning Policy Framework. Neighbourhood Plans can help to shape and direct development, but cannot propose less development than the Development Plan.



1.3 Stretton Parish Council made the decision in 2011 to prepare a Neighbourhood Plan and was subsequently awarded funding from the Government as a "Front Runner". The Parish was formally Designated by East Staffordshire Borough Council as a Neighbourhood Planning Area in November 2012, and a Neighbourhood Plan Steering Group was set up comprising parish councillors and interested local residents. The Designated Neighbourhood Area is contiguous with the Stretton Parish boundary.

- 1.4 A launch event to promote local awareness about the Neighbourhood Plan was held on 10th November 2012 at the Priory Centre, Stretton. A number of comments were recorded at the launch event and these, together with the responses from a Business Survey undertaken in April 2013, were used to help inform the content and shape of an Issues and Options document. The Issues and Options document was published for 6 weeks' consultation in Autumn 2013 and the responses to this document have been carefully considered by the Parish Council and used to help shape and inform the Draft Neighbourhood Plan.
- 1.5 The consultation responses, together with the Parish Council Steering Group comments and information about how the revised Draft Plan took the responses into account, were set out in the accompanying Issues and Options Consultation Report, which available separate document on the is as а Stretton Plan website www.strettonplan.com. This information has now been incorporated into the published Consultation Statement.
- 1.6 The Draft Neighbourhood Plan was published for consultation from 14th April 2014 to 23rd May 2014. A summary leaflet was also published and distributed throughout Stretton. Hard copies of the Draft Neighbourhood Plan together with accompanying documents including the Draft Environmental Assessment and Issues and Options Consultation Report were available for viewing at the following locations: Stretton Post Office, Stretton Surgery, Stretton News plus other community venues. The Steering Group held public Drop In events on Tuesday 15th April 2014 at the Annual Parish Meeting, The Priory Centre at 7pm and on Saturday 17th May 2014 at the Priory Centre from 10am to 12 noon. Responses were invited in writing or by email, preferably on the accompanying Response Form.
- 1.7 The Submission Neighbourhood Development Plan 2014 2031 has been amended taking into consideration the responses received on the Draft Plan. The Consultation Statement which is published alongside the Neighbourhood Plan sets out how the consultation process was undertaken, provides information on the responses received, and how objections, comments and support for policies and proposals have informed the content of the Submission Plan.
- 1.8 The Submission Stretton Neighbourhood Development Plan 2014 2031 has been subject to formal public consultation between 8th December 2014 and 26th January 2015, the Plan, accompanying documents and any outstanding objections was scrutinised by Independent Examiner, Alyson Linnegar, through a public Examination. The Examiner considered whether the Plan met the Basic Conditions, required in the Neighbourhood Planning (General) Regulations 2012 and any outstanding objections. The Examiner's report included recommendations for further modifications to the Plan. Whilst some of the recommendations have been incorporated into the plan, a decision was taken to rework a number of policies and, in agreement with East Staffordshire Borough Council, resubmit for consultation and re-examination.

Subject to confirmation from an Independent Examiner that the Plan meets the Basic Conditions the Plan will be subject to a Referendum before being formally "made" or adopted by the Borough Council as a statutory plan, used to determine planning applications in Stretton.

2.0 Planning Policy Context

2.1 Neighbourhood Plans have to be in general conformity with the Local Area Development Plan. This means that the policies and proposals in the Neighbourhood Plan should not be conflict with those in the National Planning Policy Framework (NPPF) and the adopted East Staffordshire Borough Council Local Plan. The following section sets out the planning policy framework for the Stretton Neighbourhood Plan.

2.2 National Planning Policy Framework (NPPF)¹

2.2.1 The National Planning Policy Framework (NPPF) sets out the Government's planning policies and priorities. Please see Appendix I for details of the paragraphs which are considered significant for the Stretton Neighbourhood Plan.

2.3 National Planning Practice Guidance – Neighbourhood Planning, 2014²

2.3.1 Information on the National Planning Practice Guidance – Neighbourhood Planning is contained in Appendix II

2.4 Staffordshire Local Transport Plan 3 (LTP3), 2011³

2.4.1 The Local Transport Plan sets out the County Council's proposals for transport provision in the county, including walking, cycling, public transport, car based travel and freight, together with the management and maintenance of local roads and footways.

2.5 East Staffordshire Local Plan 2012-2031⁴

- 2.5.1 The Local Plan addresses the spatial and land use implications of economic, social and environmental change and presents a development strategy and planning policy framework that will meet the development needs of the borough's residents over the period 2012 2031. The Local Plan was adopted in by East Staffordshire Borough Council on 15th October 2015.
- 2.5.2 More detailed information on each policy is contained within Appendix III.

¹ <u>https://www.gov.uk/government/uploads/system/uploads/attachment_data/file/6077/2116950.pdf</u>

² <u>http://planningguidance.planningportal.gov.uk/blog/guidance/neighbourhood-planning</u>

³ <u>http://www.staffordshire.gov.uk/transport/transportplanning/localtransportplan/home.aspx</u>

⁴ <u>http://www.eaststaffsbc.gov.uk/planning/planning-policy/local-plan-2012-2031</u>

3.0 Historical Development

- 3.1 As a village with an Anglo-Saxon place-name meaning very simply "The Village on the Street", Stretton's history goes back some 1500 years and the village is mentioned in the Doomsday survey of 1086. The village until recently supported many farms as well as a Mill that was turned into a Forge to make cannonballs which were used by Oliver Cromwell's army to destroy Tutbury Castle.
- 3.2 The first small church was built in 1838 and only a cross in the centre path in the church yard marks where the altar once stood. A new church was built in 1897 and a lot of the materials used came by canal, which runs adjacent to the village. At the time it seemed to the villagers that it was a Cathedral due to its size. The earliest non-conformist chapel was constructed on Main Street in 1873. This was replaced in 1894 by the extant Methodist Church's.
- 3.3 A school in Stretton was recorded in 1818 where pupils were charged to attend. In 1874 a new school was built in Bridge Street, which was enlarged in 1876 and 1907 and in 1997 the old School was demolished and where it stood is now the Millennium Memorial Garden.
- 3.4 The Railway came to the village in 1848 and on 1st August 1901 the Stretton and Claymills Station opened. The Tutbury Jinny ran from Burton, calling at Horninglow, Stretton, Rolleston and Tutbury. It was unique in that it was the only "push-pull" locomotive in the country. The driver had a set of duplicate controls at the rear of the train. The line was closed on 6th May 1968. The Jinny Trail is all that is left of the line. The Anglesey Arms Public House had a pay office for railway employees.
- 3.5 Hillfield Playing Field (now renamed Jubilee Playing Field) was once an old gravel pit, which belonged to Hilton Gravel Ltd, which was gifted to the Parish Council in September 1968. Stretton lost most of its farmland to gravel extraction.
- 3.6 Bitham Community Park is another well used play and recreation area adjacent to the popular bowling green and Allotments.
- 3.7 Beech Lane is one of the oldest parts of the Village along with The Green, which had thatched cottages. Parts of the old village can still be found but are now surrounded by housing and industrial estates.
- 3.8 Pirelli came to Stretton in 1929 and is still providing local employment. It was quite amazing at the time for a factory of this calibre to come to such a little village.

3.9 Over the past 53 years Stretton's population has grown immensely, although the area covered by the ward has been reduced. This can be seen from the figures in Table 1 below:

Year	Population	Households	Hectares
2011	8,611	3,570	449
2001	7,763	3,129	375
1991	7,435	2,916	451
1981	4,147	1,457	514
1971	4,258	1,440	505
1961	2,222	734	505

 Table 1 Stretton 1961-2011⁵

- 3.10 In 2000 the Boundary Commission proposed to make changes to parish and ward boundaries. The proposal was for the area south of the A38 divide (Derby Road area) to be included in Eton Ward. There were no separate Parish Councils at that time for Inner Burton. Following a successful campaign by Stretton parishioners and the Parish Council the proposed change was not made to the Parish boundary but was to the Ward boundary. The make-up of the Parish was slightly changed by renaming to have Stretton and Stretton South East.
- 3.11 Then in 2011 the Boundary Commission proposed to make changes to the County Council Division Boundaries the area north of Bitham Lane to join Dove division and the land south of the A38 divide to join Burton Town division. Following a campaign by Stretton parishioners and the Parish Council this was successfully overcome.

4.0 Stretton Today

- 4.1 Today Stretton is a pleasant, largely residential suburb located about 3 miles north of Burton-Upon-Trent town centre. Stretton ward has a population of 8,611 (2011 Census)⁶ and extends over 449 hectares.
- 4.2 The A38 bisects Stretton north east/ south west with the residential area located mainly to the north of the road, and a mix of commercial / industrial units around the Pirelli site, and some residential development to the south. The Trent and Mersey Canal meanders through the area and the housing estates give way to open countryside to the west, north and east.
- 4.3 The area has a number of natural heritage assets including the Jinny Trail linear woodland route linking Stretton to Rolleston, playing fields, a bowling club, allotments and open countryside, and an area of woodland next to the canal. Built heritage assets include several listed buildings such as St Mary's Church, the canal aqueduct and a milepost, as well as the route of a Roman Road (Ryknild Street).
- 4.4 Community facilities include a small shopping precinct with a convenience store, a larger Co-Operative supermarket, St Mary's Church, the Methodist Chapel and the Priory community centre. Schools in the area include William Shrewsbury Primary School and Fountains Special Schools Federation. Most children of secondary age attend The De Ferrers Academy.
- 4.5 In the Place Survey 2008/09 Respondents were asked how satisfied or dissatisfied they are with their local area as a place to live. In Stretton 90% of respondents were very/fairly satisfied, which is above the Borough average (79%).
- 4.6 The 2011 Census Neighbourhood Statistics⁷ provides the following information about Stretton.
- 4.7 Stretton is a relatively economically prosperous part of the country where 44.2% of the resident population are economically active compared to 40.7% in East Staffordshire and 38.6% in England. A slightly higher proportion of working people are in Professional roles (16.8% compared to 14.6% for East Staffordshire) although there are slightly fewer than for England as whole (17.5%). Stretton also has a significantly higher proportion of residents in Administrative roles (14.1% compared to 10.3% for east Staffordshire and 11.5% for England). A slightly higher proportion of Stretton's residents over 16 years have 5 or more GCSEs Grades A-C (17.1% compared to 16.1% for east Staffordshire and 15.2% for England).
- 4.8 44% of Stretton's population own their property outright, compared to 35.1% in East Staffordshire and 30.6% in England. There is a significantly higher proportion of detached properties in Stretton; 50.4% of dwellings in Stretton are detached compared to 31.1% in East Staffordshire and 22.3% in England.

⁶ http://www.ons.gov.uk/ons/guide-method/census/2011/index.html

- 4.9 Stretton's population profile shows a slightly higher proportion of older residents with 19% aged 65 and over, compared to 16.9% for east Staffordshire and 16.4% for England. Local people enjoy relatively good health with 48.9% reporting Very Good Health, compared to 45.9% for East Staffordshire and 47.2% for England.
- 4.10 Stretton also has a predominantly English population compared to many areas; 72.7% describe themselves as English only, compared to 66.2% in East Staffordshire and 60.4% in England.
- 4.11 At the Launch Event for the Neighbourhood Plan in November 2012⁸, residents were very positive about the strong sense of local community and the many activities on offer in Stretton. Local people would like to see the sense of community and local facilities maintained, and generally enjoy the green areas, woods, wildlife and opportunities for walking around the area. There were concerns about dog fouling, access to health services, traffic and parking and inadequate public transport. There were also suggestions that existing walking and cycling routes should be improved and made more accessible for everyone.
- 4.12 The Business Survey in 2013⁹ showed that there was support for more employment opportunities in tourism and cafes, although any new business related development should be located on brownfield land or use existing buildings. There were comments about the need for improved communication technologies such as broadband and that good public transport links are needed.
- 4.13 This information, together with the comments received on the Issues and Options document¹⁰ have been used to inform the Draft Neighbourhood Plan.

⁸ Stretton Neighbourhood Plan Launch Event Comments, November 2012 <u>http://www.strettonplan.com/index.html</u>

⁹ Neighbourhood Plan Business Survey Results, Stretton Parish Council, April 2013 <u>http://www.strettonplan.com/index.html</u>

¹⁰ Stretton Neighbourhood Plan, Issues and Options Consultation Report, 2014 <u>http://www.strettonplan.com/index.html</u>

Vision

Our Vision for Stretton is:

By 2031 Stretton will be a place where the health and wellbeing of the community is of paramount importance, and a high quality of life is enjoyed by everyone.

Stretton will be a place with a unique and strong identity. It will continue to be a desirable place of choice, which meets the needs of its diverse community and is welcoming to all. There will be a strong sense of community with local people involved in a wide range of local activities and events and people will use their expertise and knowledge to the benefit of others. Businesses will be attracted to Stretton, providing a range of employment opportunities for local residents. The open countryside will be protected and open spaces will be enhanced for the enjoyment of all.

Objectives

То	achieve this Vision, the Objectives for the Neighbourhood Plan are:
1.	To protect our open countryside (Neighbourhood Plan Policies S1, S2, S3, S4, S6)
2.	To protect and improve our open spaces (Neighbourhood Plan Policies S1, S2, S3, S4, S6)
3.	To improve access and use of key routes such as the Jinny Trail and the Trent and Mersey Canal (Neighbourhood Plan Policies S5)
4.	To live in an area where people feel safe and crime is low (Neighbourhood Plan Policies S5, S9)
5.	To make sure Stretton benefits from the redevelopment of the Pirelli site, and any adverse impacts are minimised (Neighbourhood Plan Policies S5)
6.	To investigate the need and possibly a site for a new burial ground (Neighbourhood Plan Policy S12)

- 7. To retain and improve community facilities using the parish precept and also Community Infrastructure Levy (CIL) where necessary (Neighbourhood Plan Policies S9, S11, S13, S14)
- 8. To identify a network of way marked walks around the area (Neighbourhood Plan Policies S5)
- 9. To work towards ensuring that access to the latest in communication technologies is available to all (Neighbourhood Plan Policy S14)
- 10. To use the Stretton Neighbourhood Plan to develop the area's sense of community and identity and to retain and enhance local distinctiveness and historic built and landscape character.
 (Neighbourhood Plan Policies S1, S2, S3, S4, S5, S7, S8, S9, S10, S11, S12, S13, S14)
- 11. To seek to ensure that flooding is neither created or exacerbated as part of future development and that steps are taken to reduce the risk of flooding as part of new development through the use of flood risk mitigation measures, sustainable surface water drainage systems and adherence to national (and local) policy on development and flood risk. (Neighbourhood Plan Policy S6)
- 12. To communicate and promote the Stretton Neighbourhood Plan to ensure it is widely known about and understood not just the Parish Council's plan, but also STRETTON'S PLAN
 (Neighbourhood Plan Policies S1, S2, S3, S4, S5, S6, S7, S8, S9, S10, S11, S12, S13, S14)
- 13. To retain existing employment sites and expand employment opportunities in Stretton.

(Neighbourhood Plan Policies S10)

6.0 Stretton Neighbourhood Plan Planning Policies

6.1 Protecting Open Space, Open Countryside, Landscapes and Wildlife



Bitham Lane Community Park

- 6.1.1 Stretton is fortunate to be located on the edge of attractive open countryside and to have several areas of open space, all of which are highly valued by local people. Areas of woodland such as the Stretton Woodland, Jinny Nature Trail, open fields, the playing field, allotments and recreation ground should be protected for the enjoyment of existing and future residents. Other areas of wildlife interest and importance such as hedgerows should be protected and enhanced.
- 6.1.2 The Parish Council is working to increase tree cover in the neighbourhood and there may be opportunities for further landscape enhancement to support local wildlife and flood risk amelioration objectives.
- 6.1.3 Recent permissions to develop land at Guinevere Avenue, for 100 dwellings and St Mary's Drive, for up to 37 dwellings along with the planning permission for 299 new dwellings at the Pirelli site will lead to a minimum of 436 new dwellings being developed in Stretton parish in the next few years. This will place additional demand on existing open space resources making it essential that these are protected and enhanced and remain an outlet for the parish's growing urban population. Further inappropriate development on green fields and open spaces will be strongly resisted in the Neighbourhood Plan
- 6.1.4 The Parish Council considers that large scale development on green fields outside the Stretton settlement boundary would put Stretton at risk of losing its individual identity as a village with a strong sense of local community; the village could become a suburb of Burton upon Trent. There are also concerns that further development to the north

and west of Stretton will lead to merging with the neighbouring village of Rolleston On Dove, although part of this area is identified as a Strategic Green Gap in the Local Plan (see Map 3). In addition much of the rural area around Stretton has historic landscape significance and supports a range of wildlife. More detail on this is provided under the Landscape Character section below, but it is important to note that the area's importance should be recognised and the rural character and setting of this area should be protected. The emphasis in the Neighbourhood Plan therefore will be on protecting the settlement boundary while encourgaging small scale, infill development on vacant or underused sites within the built up area.

Planning Policies

Policy S1 Development in the Countryside

Within the areas of countryside, identified on Map 3, new development that preserves and enhances the openness of these areas and the countryside setting of Stretton will be permitted for the following uses :

- Agriculture;
- Forestry;
- Outdoor Recreation, including buildings for such uses;
- Development that supports the growth and diversification of an existing rural enterprise;
- Outdoor and other forms of tourist related development considered suitable in the countryside;
- Conversion of existing buildings; and
- Replacement buildings that are not disproportionately larger than the original footprint.

These areas have been identified by the Parish Council as countryside areas where development will be permitted that is suitable in such countryside locations and preserves the setting of Stretton parish. Through our consultations it has been made clear that these areas are highly valued by local people and in addition the landscape to the north and east has been identified for historic landscape significance (see Map 4).

Neighbourhood Plan Objectives 1, 2, 10, 12

Landscape Character Areas

6.1.5 Map 4 "Historic Environment Character Zones" identifies different areas of historic environmental character within Stretton from the Historic Environment Landscape Assessment undertaken in 2013¹¹. Open areas to the north and east of the built up area are identified as Heritage Assets of High Sensitivity and open areas to the north of Stretton are identified as Heritage Assets of Moderate Significance. Historic maps and the surviving field patterns beyond the modern settlement boundary fossilise evidence of large areas of common land and open fields which had surrounded Stretton from at least the medieval period onwards. The open fields, which were farmed collectively by the villagers in two or more large fields, began to be enclosed from the 16th century onwards. The resultant field pattern created by this process, and enclosed by

¹¹ Staffordshire County Council 2013 Historic Environment Landscape Assessment: East Staffordshire Appendix 1 (cf. BRHECZ 3 and BRHECZ 5)

hedgerows, is particularly well preserved in the northern and north eastern parts of the Parish. To the east of Clay Mills the legacy of medieval ploughing can also be seen as extensive ridge and furrow earthworks. A watermill, possibly located on the site of the extant Clay Mills, also formed an important component of the medieval agricultural economy of Stretton.

- 6.1.6 Stretton falls within two of Natural England's National Landscape Character Areas, 68 Needwood and South Derbyshire Claylands¹² and 69 Trent Valley Washlands¹³.
- 6.1.7 Needwood and South Derbyshire Claylands National Character Area (NCA), though divided by the River Dove's wide flood plain, is predominately a rolling plateau that slopes from the southern edge of the Peak District to the valley of the River Trent in the south-west. Also in the south are frequent plantations and ancient woodlands of the former Forest of Needwood. Elsewhere, the extensively hedged and pastoral landscape is dominated by mixed farming and features a dispersed pattern of villages and other settlements. Hedgerow trees also contribute to the wooded character of this NCA. The National Forest is situated on the eastern side of the NCA.
- 6.1.8 A good network of rights of way and other trails and paths, along with ease of access from the surrounding conurbations of Derby and Burton-upon-Trent, means that the area is important for recreation. Future challenges for the area include management of flooding, maintaining the character of the farmed landscape and settlements, safeguarding water quality, and expansion of woodlands and the restoration of existing wood pasture and parkland.
- 6.1.9 The Trent Valley Washlands National Character Area (NCA) comprises the river flood plain corridors of the middle reaches of the River Trent's catchment in the heart of England. It is a distinctly narrow, linear and low-lying landscape, often clearly delineated at its edges by higher ground, and it is largely comprised of the flat flood plains and gravel terraces of the rivers.
- 6.1.10 A washland is described as an area of flood plain that is allowed to flood or is deliberately flooded for flood management purposes. Thus the Trent Valley Washlands are strongly defined by the riverine environment and periodic inundation. The key ecosystem services provided are related to water, its availability and regulation of flow. Thick superficial deposits of alluvium and river terrace gravels dominate the Washlands' geology. Variations in these, the resultant soils and the differences in elevation above and below flood levels have determined both settlement pattern and agricultural land use. Arable crops are by and large located on the freely draining soils of the river terraces and on the higher ground where fields are big and hedgerows are small with few trees. Pastoral farming generally takes place on the river flood plains, where soils are subject to frequent flooding or are naturally wet. Here fields are usually smaller and the hedgerows fuller with more tree cover. Overall woodland cover in the Washlands is very limited, although riparian trees, especially willows, provide an important component of the landscape.

¹² <u>http://publications.naturalengland.org.uk/publication/4492587?category=587130</u>

¹³ http://publications.naturalengland.org.uk/publication/5447860266991616?category=587130

- 6.1.11 The broad rivers, their riparian vegetation and the semi-natural parts of the flood plain form the main habitats of the Washlands, with flooded former gravel extraction sites introducing new wetland habitat into the area. Characteristic species are those associated with these wetlands such as grey heron, lapwing and kingfisher. The rivers have attracted humans from the earliest times, especially the gravel terraces and crossing points. Traditional buildings are typically made of red brick with clay plain tile roofs with the occasional survival of some earlier timber-framed structures, while grander dwellings and churches are often built from sandstone.
- 6.1.12 Sites of Biological Importance (SBI) within the Parish are:
 - Claymills Junction Mere (SK 260 257); and
 - Trent and Mersey Canal at Monks Bridge (SK 269 269).
- 6.1.13 There are three Biodiversity Alert Sites (BAS sites with potential to be a SBI or which have been an SBI but the condition has deteriorated) within the Parish:
 - Bitham Clay Pits (SK 246 259);
 - Dove Cliff (SK 256 276); and •
 - Princess Way (SK 250 255). •
- 6.1.14 There are records of several Protected Species in Stretton Parish and a number of BAP (Biodiversity Action Plan) species records. BAP habitats are recorded as undetermined woodland and floodplain grazing marsh. The BAP Ecosystem Action Plan identifies 3 areas in Stretton: Urban, River Gravels and Central Farmland. The latter is only found in small areas to the north.

Biodiversity Importance in Stretton

By permission of Staffordshire Ecological Record the following species have been identified as in evidence in Stretton parish.

- Bluebells
- Otter •
- All Species of Bat •
- Pipistrelle
- Water Vole

- Fieldfare
- Kingfisher •
- Redwing
- Great Crested Newt

- •
- 6.1.15 Parts of Stretton Parish lie in 3 of the Biodiversity Opportunity Zones of Canals, Rivers and Streams, the Farmland Zone and the Primary Urban Zone.

Rivers, Canals and Streams Zone

Staffordshire Biodiversity Action Plan (SBAP) Priority Habitat Types

(Further information on SBAP priority habitat types and species can be found on the SBAP website (<u>http://www.sbap.org.uk</u>). Coastal & Floodplain grazing marsh, Purple Moor Grass & Rush pasture, Lowland Meadow, Reedbeds, Eutrophic Standing Waters, Wet Woodland, and Ponds.

SBAP Priority Species

Atlantic Salmon, Brown Trout, Depressed River Mussel, Eel, Freshwater White-clawed Crayfish, Grass Snake, Lapwing, Northern Yellow Splinter Cranefly, Otter, Snipe, Spined Loach Fish and Water Vole

Objectives for the Zone

- Wetland mosaics will be the priority within this zone; maintain, restore and create wetland mosaics, with connectivity to watercourses where possible focusing on open water, Coastal & Floodplain Grazing Marsh, Purple Moor Grass & Rush Pasture and Lowland Meadow.
- There will be opportunities to create new Eutrophic Standing Waters (water bodies that are rich in minerals and organic content) through quarry restoration and it will be important that this happens within a landscape scale approach to best serve biodiversity, support existing ecosystems and ecosystem services.
- Other wetland features such as ponds and reedbeds need to be expanded, especially in networks of different successional ages.
- Maintain and enhance natural river and stream features such as meanders, backwaters, pools and riffles, braiding and presence of woody debris where it is not a flood risk.

<u>Farmland Zone</u>

SBAP Priority Habitat Types

(Further information on SBAP priority habitat types and species can be found on the SBAP website (http://www.sbap.org.uk).

Eutrophic Standing Waters, Coastal & Floodplain Grazing Marsh, Lowland Fens, Hedgerows, Lowland Dry Acid Grassland, Lowland Heathland, Lowland Mixed Deciduous Woodland, Lowland Meadow, Open Mosaic Habitats on Previously Developed Land, Ponds, Purple Moor-grass & Rush Pasture, Reedbeds, Wood-pastures & Parkland.

SBAP Priority Species

Barn Owl, Brown Hare, Bats, Farmland Seed-eating Birds, Grey Partridge, Harvest Mouse, Lapwing, Otter, Polecat, Yellow Wagtail.

Objectives for the Zone

- Reduce fragmentation of existing semi-natural habitats by linking sites through the creation of habitat corridors and networks using priority habitats where possible.
- Hedgerows, Arable Field Margins and Rivers are priorities in achieving this objective,
- Create wetland, grassland and woodland mosaics to diversify the area.
- Grasslands are particularly important, with an emphasis on Lowland Meadow and Coastal & Floodplain Grazing Marsh.
- Orchards are uncommon features in East Staffordshire and the two Farmland zones provide the most appropriate rural opportunities for the creation of new sites. Ideally, maximising the use of genetic material from old / rare fruit tree species.

Primary Urban Zone - Burton-upon Trent

SBAP Priority Habitat Types

(Further information on SBAP priority habitat types and species can be found on the SBAP website (http://www.sbap.org.uk).

Rivers, Coastal & Floodplain Grazing Marsh, Open Mosaic on Previously developed Land, Lowland Mixed Deciduous Woodland and Lowland Meadow.

SBAP Priority Species

Bats, Bumblebees, Great Crested Newt, Hedgehog, House Sparrow, Slowworm, Song Thrush and Water Vole.

Objectives for the Zone

- The primary objective for this zone is to provide semi-natural habitats within and around urban centres including Open Mosaic on Previously Developed Land, Lowland Mixed Deciduous Woodland and Lowland Meadow.
- To ensure that development is sustainable by providing permeable corridors through which species can move. In Burton this is particularly important around sites such as The Trent and Mersey Canal, a section of which is designated as a Local Wildlife Site and a Local Nature Reserve and the small woods on the eastern side of the town.
- Widen and create complementary habitats where possible for priority species. Burton supports a diverse range of non-native plant species of interest which are associated with the town's rich industrial heritage. One such plant Indian Knotgrass (Polygonum cognatum) (Stace, 2010) is known from only one site in the British Isles.
- Maintain an open corridor through development zones and link to other open green space.
- Secure and maintain positive management of urban habitats. Both Uttoxeter and Burton host areas that are defined as Open Mosaic on Previously Developed Land and, ideally, a selection of sites displaying a range of habitat types, from open, sparsely vegetated areas through to scrubby stands, needs to be retained at any one time.

The Parish Council recognises the value that landscape and wildlife have in terms of enhancing local quality of life and supporting mental and physical health by encouraging residents to get out and about and enjoy the countryside at first hand. Planning proposals will be required to maintain and enhance these special landscape qualities and demonstrate how local distinctiveness and character have been considered and incorporated into designs.

Planning Policies

Policy S2 Protecting Landscape Character

Development proposals should recognise and seek to protect and enhance the local historic environment character zones identified in Map 4. Development proposals should seek to retain mature or historic hedgerows of recognised importance. Where feasible, these trees and hedgerows should be incorporated into landscaping schemes and where removal is necessary, a replacement of similar species and/or amenity value should be provided on the site.

Neighbourhood Plan Objectives 1, 2, 10, 12

The Jinny Nature Trail



The Jinny Trail

- 6.1.16 In 1986 Stretton Parish Council acquired the southern section of the disused railway line from Burton Borough Council. Rolleston Parish Council owns the northern section where the Station once stood. Over the years the wildlife value of the area has slowly evolved and trees and plants have become established to make it the place it is today.
- 6.1.17 Entering the trail from Bitham Lane, steps lead down to a gravel path and there is a pond on the left side. There is also a disabled access from Bridge Street. The pond is fed by one of the many streams that flow through the village. Recently this area has had been enlarged, the pond has been cleaned, a small weir has been introduced to help stop debris from getting into the nearby gully along with an observation platform. New aquatic plants have been planted around the edge to help encourage aquatic life back into the pond. Three-spined sticklebacks, diving beetles, freshwater shrimps, frogs, newts, and common kingfishers have all been seen there.
- 6.1.18 Further down the trail there is a fork in the path with a set of steps leading to a brick built loading dock, where aggregates used to be loaded and transported when the railway was operating. This area is going to be cleared and the dock renovated.
- 6.1.19 Continuing down the trail towards Rolleston the trail becomes wetter even during a drought, it is heavily overgrown with Willows and tall Ash Trees. All self-set the trees even grow into the embankment, where rabbits dig their burrows and disturb the shallow tree roots, causing the trees to fall during and after stormy weather. This area is a haven for a vast variety of wildlife. As the trail borders on the edge of remaining meadow land bird life is very varied and Thrush, Fieldfare, Crow, Rook, Heron, and Raptors, who frequent the A38 can be seen, Swallow and Swift visit the area during the summer months. Goldfinches have also started to come back as pesticides in the 1970s killed these and many other species. At dusk, Redwings and Blackbirds gather to roost in the hawthorns and willows on winter evenings. Carrying on down the trail it narrows, wild Blackberry grows which provides nesting for a small song bird, the Lesser White Throat. The Cuckoo visits the wooded area in the spring. Tawny and Little Owls roost in the trees. There are Tree creepers, Greater Spotted Woodpecker, Long Tailed, Great, and Blue Tit and Robin that frequent our gardens, Tree and Hedge Sparrow all to be seen along the walk and many more.

- 6.1.20 Pipistrelle Bats can be seen during the summer months after dusk, hunting for insects they roost during the day in properties in the neighbourhood.
- 6.1.21 Briars grow amongst the brambles. This is a place where Rose Gall Wasps lay their eggs in the rose hips. On the embankment Rosebay Willow Herb produce spikes of purple flowers where the Elephant Hawk Moth lays its eggs, their caterpillars are pink. Voles also have runs around these plants as they don't like open ground. On open areas flowers such as Birds foil, Trefoil, Coltsfoot, Umbellifers, Lady's Smock, Cuckoo spit, and the Common Spotted Orchid have been found. These habitats all support insects and butterflies.
- 6.1.22 There is evidence of Badger and Fox along the Trail.
- 6.1.23 The Jinny Nature Trail is open to all to enjoy, for walking and observing the many aspects of nature at first hand.



The Green

- 6.1.24 The Green is smaller today than in earlier times. There were no houses actually built on it, just a few thatched cottages around the edge of a large expanse of grass with a pond in the middle. Later a road was made across the centre, the thatches disappeared and smaller cottages were built. It is now a small grassed area with ornamental trees and shrubs.
- 6.1.25 In early spring 2013 Waxwings visited the Green and surrounding gardens. These are very rare, friendly birds and are normally only found on the east coast of Britain. Due to the cold winter they had come looking for the berries they crave, Cotoneaster, Rowan, and Hawthorn.



Waxwing (Photograph reproduced by kind permission of Liz Winson)

The Canal

- 6.1.26 The Trent and Mersey Canal runs along the east of the village and forms part of the designated Conservation Area. It was surveyed in 1758, fully opened in 1777 and is 93.5 miles long. The Engineer James Brindley died before its completion in 1772. The Canal is still well used by Barges, fishermen, cyclists, and walkers.
- 6.1.27 In 2005 The Kingfisher Trail opened and this runs from Princess Way in Stretton to Dallow Lock, Horninglow. It is maintained as habitat for kingfishers, Heron, along with Swan, Duck and Moorhen. The fishermen also have a variety of fish to catch including Zander and Pike sport fish, along with Barbel, Perch, and Chub





Heron

Kingfisher



Trent and Mersey Canal Bridge 29 (Photographs reproduced by kind permission of Liz Winson)

Planning Policies

Policy S3 Protection and Enhancement of Local Wildlife

Any proposals for new development will be required to demonstrate how the design has taken into account its potential impact on local habitats and species.

Developers will be required to ensure that appropriate measures are put in place to protect wildlife and enhance biodiversity and important habitats. Such appropriate measures may include for instance use of swift bricks, bat and owl boxes, and incorporating native local species in landscaping schemes.

Neighbourhood Plan Objectives 1, 2, 10, 12

6.1.28 Before development proposals are submitted sites should be assessed by Chartered Institute of Ecology and Environmental management (CIEEM) members according to methodologies published by CIEEM. Any proposals for biodiversity enhancement should be in line with the Biodiversity Opportunity Map (see paragraph 6.1.15 above).

Planning Policies

Policy S4 Wildlife Corridors and Stepping Stones

Wildlife corridors and "stepping stones" are protected and development which is likely to have an unacceptably adverse impact on wildlife corridors and stepping stones will not be permitted. Please see Map 5

New development proposals on sites in Stretton will be required to demonstrate measures which support and enhance the wildlife value of these features.

Neighbourhood Plan Objectives 1, 2, 10, 12

Stepping stones are defined as discontinuous patches of habitat and natural features that enable wildlife to disperse and migrate. Some features are not physically continuous – hedges, for example, often have gates in them – and these can be considered to be "stepping stones" rather than the continuous "wildlife corridors".

The Definition of a wildlife corridor is an area of habitat connecting wildlife populations separated by human activities or structures (such as roads, development or logging).

Street Furniture and Clutter

6.1.29 The Parish Council is concerned that in some areas the provision of signage and street furniture is overly dominant in the street scene. In Stretton the areas around Princess Way and Derby Road are particularly problematic, with signage cluttering the streetscape. This causes "visual clutter" and poor siting of bollards, public waste bins and seating etc can cause a hazard to pedestrians and those with mobility problems or poor eyesight. New proposals for signage and street furniture should demonstrate a clear need and give careful consideration to design and siting to avoid clutter.

Planning Policies

Policy S5 Signage and Street Furniture

Proposals for new signage and street furniture in Stretton should demonstrate a clear and identified need and where appropriate seek to protect and enhance the character of the built environment. Proposals will be required to take into consideration existing signage and street furniture in the streetscape, and should be designed and sited to avoid forming an obstruction or causing visual clutter.

Proposals for well-designed new and improved signage to promote walking and cycling routes and local heritage will be supported.

Where feasible proposals to consolidate signage to reduce street clutter will be supported.

Neighbourhood Plan Objectives 3, 4, 5, 8, 10, 12

6.2 Reducing Flood Risk

- 6.2.1 The Strategic Flood Risk Assessment Level 1 and 2 and Strategic Flood Risk Assessment Update 2013¹⁴ identify much of the land to the north east of the built up area of Stretton as within Flood Zones 2 and 3 – see Map 6 and Map 7 below. Flood Zone 2 is considered to be medium risk – flooding from a 1 in 1,000 year (0.1% AEP) fluvial or tidal event, and Flood Zone 3 is considered high risk – flooding from a 1 in 100 year (1% AEP) fluvial event or a 1 in 200 year (0.5% AEP) tidal event. The NPPF states that all proposals in Flood Zones 2 and 3 should be subjected to the Sequential Test, the Exception Test (if required), and accompanied by a Flood Risk Assessment.
- 6.2.2 The Assessment makes reference to Bitham Lane brook in Stretton when discussing water drainage paths as a "small watercourse draining the 'Outwoods' area of Burton between Horninglow and Stretton and feeding into the Northern end of the Knightsbridge Way balancing lake." Table 1 in the document *Summary of locations shown to have had flooding problems in 2012* lists the following locations in Stretton: Britannia Drive (cause unknown), Corden Avenue (highway and land drainage), Hillfield Lane (surface water sewage problems), Moor Furlong (highway drainage problem), Sunningdale Close (surface water runoff), Beech Avenue (watercourse folding potential scheme planned).
- 6.2.3 The Parish Council is concerned that additional hard surfaces associated with new development could exacerbate flooding problems and flood risk in the Parish by increasing run off and adding to pressures on existing drainage and sewerage systems.

Policy S6 Flooding

Wherever feasible development proposals will be expected to incorporate sustainable drainage systems (SUDS).

Neighbourhood Plan Objectives 1, 2, 11, 12

These Neighbourhood Plan policies are supported by the following development plan policies

East Staffordshire Local Plan, 2031 Policies

Strategic policies

1 East Staffordshire approach to sustainable development

9 Infrastructure delivery and implementation

- 22 Supporting communities locally
- 23 Green infrastructure

24 High quality design

27 Climate change, water body management and flooding

¹⁴ www.eaststaffsbc.gov.uk/Planning/PlanningPolicy/LocalPlanEvidenceBase/Pages/Environment.aspx

6.3 Protection of Built Heritage



Fishing Pond and Pumping Station

- 6.3.1 Stretton has a long history of human activity with prehistoric sites being identified on aerial photography before the final phases of housing expansion occurred in the late 20th century. These sites, the earliest of which may date to the Bronze Age, form part of the story of the wider exploitation of the Trent and Dove valleys during the prehistoric period for which extensive evidence has been found. An Iron Age farmstead, which continued in occupation into the Roman period, was archaeologically excavated in the 1960s near Clay Mills. This site was still occupied when the Roman Rykneld Street was constructed as part of the first phases of the military advance from southern Britain in the late 1st century/early 2nd century AD. The line of the road is now partly followed by the A5121 (Derby Road) through Stretton. The place name Stretton means "The village on the Street" and it is Rykneld Street to which this refers. Evidence for an Anglo-Saxon cemetery was found during the mid-19th century between the current village and Rykneld Street, although little further detail is known. Elsewhere within the Trent valley similar cemeteries have been dated to between the 6th and 9th century AD. Stretton is also recorded in Domesday Book (1086), however, it is likely that the settlement referred to at this date was located to the south of the modern parish and nearer to Rykneld Street. It has been suggested that the village may have relocated to its present position around the 13th century when it formed one of the estates belonging to Burton Abbey.
- 6.3.2 The historic core of the village, where the greatest concentrations of historic buildings can be found, is focussed around The Green, which survives within the modern urban landscape, although it is likely to have been much larger in the medieval period. The legacy of Stretton's rural past is also legible in the winding roads and the surviving traditional farmsteads which, although no longer in agricultural use, include the Grade II Listed Bridge Farmhouse and associated working buildings and 89 Church Road.
- 6.3.3 It is likely that the prosperity of the brewing industry in nearby Burton-upon-Trent from the late 18th century onwards also benefitted Stretton. This may be evidenced in the earliest surviving buildings which were largely improved or rebuilt during the 18th and 19th centuries. Small-scale expansion had occurred to the south of the village by the late 19th century along Beech Lane where two-storey red brick terraces and cottages survive in some numbers. Further benefits to the community included the establishment of a number of schools during the early 19th century. The site of the earliest of these schools, first recorded in 1818 and which survived until 1907, now forms the Millennium Memorial Garden. The Grade II* St Mary's Church was built in

1897 for John Gretton of the Bass Company. A lot of the materials came via the Trent and Mersey canal which runs to the south of the village and was constructed in the late 18th century. The earliest non-conformist chapel was constructed on Main Street in 1873. This was replaced in 1894 by the extant Methodist Church.

- 6.3.4 The corn mill at Claymills was abandoned in 1733 and in 1755 it was converted to a forge and ironworks, with slitting mills being recorded in 1807. It continued use as an ironworks until the 1920s, when it was converted to a grinding mill.
- 6.3.5 The Burton-upon-Trent branch of the North Staffordshire Railway was constructed, on a north-south alignment through Stretton, in 1848 and on 1st August 1901 the Stretton and Claymills Station opened. The Tutbury Jinny ran from Burton, calling at Horninglow, Stretton, Rolleston and Tutbury. The line closed on 6th May 1968 and now forms an important community amenity in the form of the Jinny Nature Trail.
- 6.3.6 Gravel extraction played an important part in Stretton's economic history and a former gravel pit, owned by Hilton Gravel Ltd, was gifted to the Parish Council in September 1968. The site formed part of Hillfield Playing Field, now renamed Queen Elizabeth II Jubilee Playing Field.
- 6.3.7 Pirelli came to Stretton in 1929 and is still providing local employment. The arrival of this multi-national company to Stretton contributed to the expansion of housing across this area during the mid and late 20th century. This has included some infilling and redevelopment within the historic core of Stretton around The Green and along Bridge Street and Main Street. The later housing estates reflect the changing needs of the community driven by economic prosperity from the mid-20th century onwards.
- 6.3.8 This evidence base for the significance of the historic environment within the Parish is based upon three sources and developers are strongly encouraged to consider these sources when preparing new development proposals in Stretton:
- 1) Staffordshire Historic Environment Record (HER)¹⁵ which is a constantly evolving publically accessible database of all the historic and archaeological sites, monuments, finds, buildings and landscapes within Staffordshire;
- 2) 'Historic Environment Assessment: East Staffordshire (August 2013)' (HEA)¹⁶ which was produced by Staffordshire County Council on behalf of East Staffordshire Borough Council to assess the historic environment in specific areas of the Borough to address housing expansion specifically and incorporates the majority of the rural parts of Stretton Parish;
- 3) 'Staffordshire Extensive Urban Survey: Burton-upon-Trent Historic Character Assessment (April 2012)' (EUS)¹⁷ which was produced by Staffordshire County Council with funding from English Heritage to look at all of the county's historic towns and which incorporates the built part of Stretton Parish.

¹⁵ www.staffordshire.gov.uk/Historic-Environment-Record

¹⁶ www.staffordshire.gov.uk/Historic-Environment-Assessments.aspx

¹⁷ www.staffordshire.gov.uk/Extensive-Urban-Survey

- 6.3.9 The East Staffordshire Historic Environment Assessment (HEA) project in particular has identified that there is a high potential for below ground archaeological remains, particularly associated with prehistoric and Roman activity, to survive across the parish due to its location within and adjacent to the valleys and confluence of the rivers Trent and Dove.
- 6.3.10 There are several buildings and features of historical interest within Stretton¹⁸. Statutory Listed buildings, marked by the blue triangles in Map 9, include:
 - Bridge Farmhouse, Listed Grade II, early 19th C
 - Church of St Mary, Listed Grade II*, 1895-7
 - Trent and Mersey Canal Milepost, Listed Grade II, 1819
 - Milepost Derby Road, Listed Grade II, early 19th C
 - Dovecliffe, Listed Grade II, early 19th C
 - Canal Aqueduct, Listed Grade II c1777
 - Monks Bridge, Road Bridge, Listed
 - Claymills Pumping Station Listed Grade II*
- 6.3.11 A section of the Trent and Mersey Canal conservation area is included within the Parish and this provides a significant built and natural heritage asset which is appreciated and enjoyed by local people. There is also a Scheduled Ancient Monument at Monks Bridge, and the course of a Roman Road, "Ryknield Street", runs along the eastern boundary of the Parish.

Policy S7 Protecting Archaeology in Stretton

Development proposals should demonstrate that they have taken into account the potential to impact upon above and below ground archaeological deposits and identify mitigation strategies to ensure that evidence which could contribute to our understanding of human activity and past environments are not lost. Lack of current evidence of sub-surface archaeology must not be taken as proof of absence and in all instances the Staffordshire Historic Environment Record (HER) held by the County Council should be consulted at an early stage in the formulation of proposals.

Neighbourhood Plan Objectives 10, 12

6.3.12 In addition the Neighbourhood Plan Steering Group have identified local built heritage assets, which are considered to be of local importance and listed in Appendix IV.

A 'locally listed building' is a building, structure or feature which, whilst not listed by the Secretary of State for its national importance, is felt to be of local importance due to its architectural, historical or environmental significance.

Buildings are added to the local list in recognition of their value as irreplaceable historic assets which contribute to the quality of the local environment by enhancing the street scene and sustaining a sense of distinctiveness. Groups of buildings that contribute significantly to the appearance of a street are also eligible for inclusion on the local list.

¹⁸ <u>http://www.english-heritage.org.uk/professional/protection/process/national-heritage-list-for-england/</u>

The purpose of the local list is to ensure that care is taken over decisions affecting the future of these buildings, and that their special status is taken fully into account. Alterations should respect the particular character and interest of the building, and any works carried out should use appropriate materials and retain any features of architectural or historic interest.

Currently, local listing is supported by the National Planning Policy Framework (NPPF) in particular, paragraphs 126 to 131. The NPPF defines heritage assets as including designated heritage assets and assets identified by local planning authority (including local listing).

For proposals requiring consent that affect a building or structure on the Local Heritage List below, the applicant must demonstrate how the heritage asset will be protected or enhanced. A Borough wide local list is under consideration by the Borough Council and properties on the list below will be incorporated into this. It is intended however, to play an important role in helping to influence planning decision.

English Heritage produced a best practice guide in May 2012 which included a suggested criterion for assessing the suitability of buildings being added to a list. Stretton Parish Council had regard to this best practice when preparing the proposed local list of heritage assets. Work is ongoing on preparing the list but considered candidate buildings/structures are contained in Appendix IV.

6.3.13 The List of Local Heritage Assets will be submitted by the Parish Council for approval by East Staffordshire Borough Council.

Planning Policy

Policy S8 Locally Important Heritage

Proposals requiring consent which affect Local Heritage Assets as identified on Map 9 and listed in Appendix IV must demonstrate how they protect or enhance the heritage asset.

Where renovation or alteration of locally listed heritage assets is proposed such changes should be designed sensitively, and with careful regard to the heritage asset's historical and architectural value and appropriate attention to the assets setting.

Where a proposal would result in the loss of, or substantial harm to a locally listed heritage asset, such proposals will only be permitted should substantial public benefit resulting from the proposal be demonstrated which would outweigh the loss or harm to the asset and its setting.

Neighbourhood Plan Objectives 10, 12

These Neighbourhood Plan policies are supported by the following development plan policies.

East Staffordshire Local Plan, 2031 Policies

<u>Strategic policies</u> 1 East Staffordshire approach to sustainable development

24 High quality design

25 Historic environment

Detailed policies

5 Protecting the historic environment: all heritage assets, listed buildings and conservation areas and archaeology

6 Protecting the Historic Environment: Other Heritage Assets

6.4 Improving Accessibility for All



Woodland Walk

Walking

- 6.4.1 There is a need to improve accessibility for all throughout Stretton to support local communities, reduce the need for car travel and encourage healthy lifestyles. The Parish includes a network of footpaths providing access to the surrounding attractive open countryside and there are opportunities for developing a series of "Parish Walks" promoting lesser known routes and features of local interest. The Jinny Trail is well used and is a good example of the Parish Council already working to improve local Green Infrastructure and to support local biodiversity objectives. There is also an established "walking bus" to encourage local children to walk to primary school.
- 6.4.2 The canal towpath also offers significant opportunities for walking and cycling and encouraging sporting use of the canal may also merit consideration.

Actions for the Parish Council

Action 1

Developer contributions (which are related to the development) or Community Infrastructure Levy (CIL) funding made available to the Parish Council from a development; and other sources of funding will be sought to support the promotion and improvement of the Parish Walks.

Action 2

The Parish Walks identified on Map 10 will be promoted and enhanced through signage and environmental improvements to improve accessibility for all. Further work is needed to assess these and to prioritise areas for improvements such as seating and drop kerbs. Where steps are the only option, signage should be improved to advise users that there are steps ahead and to suggest alternative routes where available.

The full description of each Parish Walk is provided in Appendix VI.

Action 3

The Parish Council will work to develop improved linkages for walks connecting to neighbouring parishes to support and enhance health and wellbeing beyond Stretton Parish. To support this the Parish Council will also work to improve signage in the area.

Traffic and Transport

- 6.4.3 Stretton has access to local bus services serving Burton-upon-Trent town centre. However there is a need to improve services to local health facilities such as the hospitals and doctors' surgeries.
- 6.4.4 Stretton is affected by busy road traffic. Extensive traffic calming already slows through traffic down but there are concerns about parking on double yellow lines, speeding traffic on Church Road and Bitham Lane and parking in the vicinity of schools and on grass verges.

Action for the Parish Council

Action 4

The Parish Council will work with Staffordshire County Council, East Staffordshire Borough Council and neighbouring parishes to seek developer contributions and other financial resources to support improvements in local bus services, particularly where proposed new development within or near to Stretton is likely to have a traffic impact on the village.

Such contributions will be targeted towards improving the frequency and routing of bus services by working with local bus operators, linking Stretton to Burton town centre and local services such as the hospitals.

Action 5

The Parish Council will work to improve local awareness of traffic problems by supporting the provision of locally designed signs to encourage traffic so slow down and improve the environment for pedestrians and cyclists. The promotion of responsible driving will continue as part of the "Pride in Stretton" work.

6.5 Community Facilities



- 6.5.1 The Parish Council recognises the important contribution that local services and facilities make towards enhancing local health and quality of life. Stretton has a range of community facilities and services, which should be protected.
- 6.5.2 These include:
 - Local shops including supermarkets, post office, newsagents, takeaways
 - Churches and church halls
 - Social and sports clubs and associations
- 6.5.3 Such community facilities help to engender a stronger sense of community and pride and make Stretton an attractive and appealing location for people to live in. However some residents feel that more could be done in the summer months to bring people together, for example through a local fete, or sports activities for children in school holidays.

Hillfield House	Protect as a health facility
St Mary's Church, Church Hall and Field	Protect as a community facility
Stretton Allotments	Protect as a community facility
Stretton Methodist Church	Protect as a community facility
Schools – William Shrewsbury Primary, Fountains	Protect as education facilities and also
Special Schools Federation, de Ferrers Academy	provision of sports fields
Sporting Venues - Stretton Bowls Club, The	Protect as facilities where sports and
Anglesey Bowling Green, Meadow Lane Football	recreation can take place
Pitch, Fishing Pond off Meadow Lane, Bitham	
Lane Community Park, Queen Elizabeth Jubilee	
Playing Fields, Jinny Nature Trial, Woodland Walk	
Community Venues - Priory Centre, Stretton	Protect as community and recreational
Social Club, St Mary's Church Hall, Stretton	facilities
Methodist Church	

Table 2 Protected Community Facilities

Planning Policies

Policy S9 Protection of Local Facilities

Local retail, commercial business and community facilities (as defined in Table 2) in Stretton will be protected. Residential uses on the first floor level of retail and business facilities will be supported.

Where planning consent is required the loss of such facilities will be resisted unless it can be demonstrated that such facilities are no longer necessary or viable, or where adequate alternative provision is made to meet the needs of the community.

Neighbourhood Plan Objectives 4, 7, 10, 12

Policy S10 Local Employment

Proposals for redevelopment or change of use of existing employment premises will only be permitted where :

- a. The existing use can be shown to be no longer viable OR
- b. Equivalent, or better, provision is made elsewhere to replace the proposed loss of employment space

New employment uses including social enterprises and cooperatives will be supported subject to other policies in the Neighbourhood Plan. The redevelopment of brownfield sites and/or re-use of existing buildings will be particularly encouraged.

Neighbourhood Plan Objectives 13

6.5.4 The Parish Council and wider community value the wide variety of local employers in the parish and recognise that social enterprises and cooperatives play a valuable part in the employment opportunities for local people. The use of brownfield sites in the Parish will be encouraged where viable.

Outdoor Sports, Recreation and Open Space

6.5.5 The East Staffordshire Outdoor Sport Delivery and Investment Plan, June 2013¹⁹ identifies deficiencies in Burton for the following playing pitch types, currently and by 2031: junior football, mini football, cricket and youth rugby. The deficiency in playing provision is 65.44 ha in Burton, based on housing growth figures. There is latent demand expressed for junior football equating to the need for 5 junior football pitches in Burton, and a small shortfall of Rugby pitches. There is also a current deficiency of 1 cricket pitch in Burton.

¹⁹

www.eaststaffsbc.gov.uk/Planning/PlanningPolicy/Documents/EvidenceBase/HealthandWellBeing/ESBC%20%20Out door%20Sport%20Delivery%20and%20Investment%20Plan%20-%20Adopted%20(Cabinet%20June%202013).pdf

- 6.5.6 The proposed redevelopment of the Pirelli site in Stretton includes the contribution to replacing the cricket pitch.
- 6.5.7 The existing bowling club, football pitches, golf club and other open space facilities are protected by the Local Plan 2006 Saved Policy L1 and Submission Local Plan Strategic Policy 32. However Stretton Parish Council also recognises the importance of local sports facilities to health and wellbeing, and the need to enhance and improve existing facilities to meet current and future needs in line with the east Staffordshire Outdoor Delivery and Investment Plan above.
- 6.5.8 The Parish Council have assessed all the open spaces, outdoor sports and recreation facilities in the area. This assessment has looked at accessibility, use, quality and character and identified a number of spaces and facilities, see Map 11, that will be protected. Proposals to enhance and improve these areas will also be encouraged.

Planning Policy

Policy S11 Outdoor Sports, Recreation Facilities and Open Space

The outdoor sports, recreation facilities and Open Spaces, identified in Map 11 will be protected. Development proposals that would lead to a reduction in the quality of these facilities and spaces, or, in the case of open spaces, lead to a reduction in the size of open space will only be permitted where the existing facilities are re-provided to a better quality or quantity in an accessible location to be agreed with the Parish Council.

The Parish Council will support proposals to enhance and improve these and any other local outdoor sports and recreation facilities in Stretton. The Parish Council will work to secure developer contributions to achieve such improvements.

Exceptions to this policy will be for the appropriate scale development of schools within the Parish meeting the demand for school places. Any alteration or extension should not compromise the on site open space and where this is put under pressure, areas of open space and facilities should be provided.

Neighbourhood Plan Objectives 2, 7, 10, 12

Action for the Parish Council

Action 6

The Parish Council will continue to promote the use of the Priory Centre as a community centre and will support appropriate plans to improve community provision. The Parish Council will also support and promote other existing clubs and facilities in the area, for instance by helping to identify sources of funding such as developer contributions.

These Neighbourhood Plan policies are supported by the following development plan policies

East Staffordshire Local Plan, 2031 Policies

Strategic policies

1 East Staffordshire approach to sustainable development

9 Infrastructure delivery and implementation

20 Town and local centres hierarchy


21 Managing town and local centres

22 Supporting communities locally

32 Outdoor sports and open space policy

34 Health and wellbeing

6.6 Burial Ground



St Mary's Churchyard

- 6.6.1 The Parish Council is concerned that the existing grave yard is reaching capacity. There is an urgent need to identify a new area of land for burial use, preferably within the Parish Boundary, to meet local needs.
- 6.6.2 St Mary's Church has advised that the churchyard has an estimated 23-28 grave spaces left for burials. One part of the churchyard is only able to be used for single burials due to underground water, which prevents digging for double plots. Indications are that the churchyard will be closed for burials in 3 years. There is still plenty of space remaining for cremated remains.
- 6.6.3 East Staffordshire Borough Council has two cemeteries Stapenhill and Rolleston on Dove. The Stapenhill cemetery has over 300 multi faith grave spaces lasting 7 years. There are also reserved areas for Roman Catholic and Forget-me-not children's burials. The Rolleston on Dove cemetery has over 200 spaces. ESBC are estimating that they have total provision for between 7 10 years. They also have an additional reserved area for use at time of any pandemic.
- 6.6.4 Other Parish Councils are also running out of local burial space Anslow and Tutbury being the nearest to Stretton. When these and Stretton are closed there will be an impact on Borough provision and this could greatly reduce the prediction of 10 years' supply. The policy for new burial grounds should be used as a means of opening the dialogue with landowners.

Planning Policy

Policy S12 Burial Ground Provision

Proposals for new burial grounds in the Parish will be supported in principle, provided that they are accessible, located close or adjacent to the existing built up area and local residential amenity is protected

Neighbourhood Plan Objectives 2, 6, 10, 12

The Parish Council will work with landowners and local churches to bring forward suitable sites for new burial grounds to increase local capacity. Further work will be required to consider feasibility and to identify funding sources to support the acquisition of sites.

The proposed burial grounds should be acceptable providing that there are no burials into standing water informed by an appropriate risk assessment in line with the Environment Agency's Cemetery Guidance and Policy²⁰, that is, burials should take place within the unsaturated zone (between land surface and water table).

These Neighbourhood Plan policies are supported by the following development plan policies

East Staffordshire Local Plan, 2031 Policies

Strategic policies 1 East Staffordshire approach to sustainable development 9 Infrastructure delivery and implementation 22 Supporting communities locally

34 Health and wellbeing

²⁰ http://cdn.environment-agency.gov.uk/scho0404bgla-e-e.pdf

6.7 Local Businesses



- 6.7.1 A number of businesses operate from Stretton, ranging from retailing and services to manufacturing. They provide local employment opportunities and contribute to the Parish's economy.
- 6.7.2 The Neighbourhood Plan Steering Group considers that the Plan should support the local business community. In order to gain a better understanding of the issues facing local businesses a questionnaire was sent to around 100 local employers and businesses in April 2013. 14 businesses responded, giving a response rate of 14%. Employers that responded ranged in size from those employing 90 people to some with only 1 employee.
- 6.7.3 The full results of the survey are provided in on the Neighbourhood Plan website (www.strettonplan.com). In summary, the key issues identified were that the Neighbourhood Plan should encourage employment related to leisure and community facilities to support the local community, new development should be on brownfield land only and transport infrastructure including public transport should be improved.

Planning Policies

Policy S13 Local Economic Facilities

Development which provides additional employment opportunities will be supported in principle in appropriate locations, and on sites with good accessibility and close to other existing local facilities, subject to other policies in the Neighbourhood Plan.

Development which provides additional community services and space for social enterprises and cooperatives to thrive will also be supported in principle, subject to local planning policies.

Neighbourhood Plan Objectives 7, 10, 12

Definition of Social Enterprise – A social enterprise is an organisation that applies commercial strategies to maximise improvements in human and environmental wellbeing, rather than maximising profits for external shareholders. Social enterprises can be structured as a for-profit or non-profit, and may take the form of a cooperative, mutual organisation, a disregarded entity, a social business, or a charity organisation.

Policy S14 New Communications Technologies

The development of new high speed broadband infrastructure to serve the Parish will be supported where it is sympathetically designed and sited.

When appropriate all new development will be required to make provision for high speed broadband and other communication networks.

Neighbourhood Plan Objectives 7, 9, 10, 12

These Neighbourhood Plan policies are supported by the following development plan policies

East Staffordshire Local Plan, 2031 Policies

Strategic policies

3 Provision of homes and jobs 2012-2031

9 Infrastructure delivery and implementation

20 Town and local centres hierarchy

21 Managing town and local centres

22 Supporting communities locally

24 High quality design

35 Accessibility and sustainable transport

7.0 Monitoring and Review

- 7.1 As with other parts of the Local Plan, the Neighbourhood Plan is required to have guidance pertaining to its monitoring and review. Given that the document sits within the framework set by National Policy and the Borough wide strategic policies and allocations the monitoring and review process should simply ensure that the plan takes account of evidence documentation and reports being undertaken or updated.
- 7.2 As the plan will form part of the Local Plan for East Staffordshire, it will be subject to review as part of the Annual Monitoring report (AMR) on a yearly basis. The Annual Monitoring Report already includes many of the monitoring and review mechanisms that will affect these policies given that they nest within the wider Strategic Policies at Borough level.

As a result it is considered that the current monitoring arrangements for the policies will be sufficient in most cases.

- 7.3 The Neighbourhood Plan has been prepared to guide development up to 2031. This is in line with the Local Plan for East Staffordshire Borough Council which provides the strategic context for the plan. It is unlikely that the plan will remain current and relevant for the whole Plan period and may, in whole or in part, require some amendments before 2031.
- 7.4 In all cases, the Parish Council and its partners should consider undertaking a partial review of the Neighbourhood Plan in 5–6 years (around 2020) and then a full review should begin no later than 2025

APPENDICES

Appendix I National Planning Policy Framework

The following paragraphs of the National Planning Policy Framework are considered significant for the Stretton Neighbourhood Plan.

Para. 6. The purpose of the planning system is to contribute to the achievement of sustainable development.

Para 7. There are three dimensions to sustainable development: economic, social and environmental. The planning system as a number of roles:

- an economic role
- a social role
- an environmental role.

Para 16. Neighbourhoods should:

• develop plans that support the strategic development needs set out in Local Plans, including policies for housing and economic development;

• plan positively to support local development, shaping and directing development in their area that is outside the strategic elements of the Local Plan; and

• identify opportunities to use Neighbourhood Development Orders to enable developments that are consistent with their neighbourhood plan to proceed.

Para 183. Neighbourhood planning gives communities direct power to develop a shared vision for their neighbourhood and deliver the sustainable development they need. Parishes and neighbourhood forums can use neighbourhood planning to:

• set planning policies through neighbourhood plans to determine decisions on planning applications; and

• grant planning permission through Neighbourhood Development Orders and Community Right to Build Orders for specific development which complies with the order.

Para 184. Neighbourhood planning provides a powerful set of tools for local people to ensure that they get the right types of development for their community. The ambition of the neighbourhood should be aligned with the strategic needs and priorities of the wider local area. Neighbourhood plans must be in general conformity with the strategic policies of the Local Plan. To facilitate this, local planning authorities should set out clearly their strategic policies for the area and ensure that an up-to-date Local Plan is in place as quickly as possible. Neighbourhood plans should reflect these policies and neighbourhoods should plan positively to support them. Neighbourhood plans and orders should not promote less development than set out in the Local Plan or undermine its strategic policies.

Para 185. Outside these strategic elements, neighbourhood plans will be able to shape and direct sustainable development in their area. Once a neighbourhood plan has demonstrated its general conformity with the strategic policies of the Local Plan and is brought into force, the policies it contains take precedence over existing non-strategic policies in the Local Plan for that neighbourhood, where they are in conflict. Local planning authorities should avoid duplicating planning processes for non-strategic policies where a neighbourhood plan is in preparation.

Appendix II National Planning Practice Guidance – Neighbourhood Planning, 2014

Information on the National Planning Practice Guidance – Neighbourhood Planning is detailed below.

A neighbourhood plan should support the strategic development needs set out in the <u>Local Plan</u> and plan positively to support local development (as outlined in <u>paragraph 16 of the National</u> <u>Planning Policy Framework</u>.

A neighbourhood plan must address the development and use of land. This is because if successful at examination and referendum the neighbourhood plan will become part of the statutory development plan once it has been made (brought into legal force) by the planning authority. Applications for planning permission must be determined in accordance with the development plan, unless material considerations indicate otherwise (see <u>section 38(6) of the Planning and Compulsory Purchase Act 2004</u>).

Neighbourhood planning can inspire local people and businesses to consider other ways to improve their neighbourhood than through the development and use of land. They may identify specific action or policies to deliver these improvements. Wider community aspirations than those relating to development and use of land can be included in a neighbourhood plan, but actions dealing with non land use matters should be clearly identifiable. For example, set out in a companion document or annex.

Neighbourhood plans, when brought into force, become part of the development plan for the neighbourhood area. They can be developed before or at the same time as the local planning authority is producing its <u>Local Plan</u>.

A draft neighbourhood plan or Order must be in general conformity with the strategic policies of the development plan in force if it is to meet the <u>basic condition</u>. A draft Neighbourhood Plan or Order is not tested against the policies in an emerging Local Plan although the reasoning and evidence informing the Local Plan process may be relevant to the consideration of the basic conditions against which a neighbourhood plan is tested.

Where a neighbourhood plan is brought forward before an up-to-date Local Plan is in place the qualifying body and the local planning authority should discuss and aim to agree the relationship between policies in:

- the emerging neighbourhood plan
- the emerging Local Plan
- the adopted development plan

with appropriate regard to national policy and guidance.

The local planning authority should take a proactive and positive approach, working collaboratively with a qualifying body particularly sharing evidence and seeking to resolve any issues to ensure the draft neighbourhood plan has the greatest chance of success at independent examination.

The local planning authority should work with the qualifying body to produce complementary neighbourhood and Local Plans. It is important to minimise any conflicts between policies in the neighbourhood plan and those in the emerging Local Plan. This is because <u>section 38(5) of the Planning and Compulsory Purchase Act 2004</u> requires that the conflict must be resolved by the decision maker favouring the policy which is contained in the last document to become part of the development plan.

Appendix III East Staffordshire Local Plan - Relevant Policies

The following policies from the East Staffordshire Local Plan 2012-2031 are of particular relevance to the Stretton Neighbourhood Plan.

STRATEGIC POLICY 1 East Staffordshire Approach to Sustainable Development

In line with Principle 1, development proposals will be required to demonstrate the principles of sustainable development and will be assessed against the presumption in favour of sustainable development as interpreted and applied locally to East Staffordshire Borough Council.

STRATEGIC POLICY 2 Settlement Hierarchy

Development will be directed towards the most sustainable locations in accordance with the following settlement hierarchy:

Main Towns - Burton upon Trent and Uttoxeter

NEIGHBOURHOOD POLICY 1 Role of Neighbourhood Plans

Neighbourhood Plans will be in general conformity with the relevant requirements set out in the strategic policies. Of particular importance is SP2 which seeks to locate new development within existing settlements. Neighbourhood Plans have the ability to:

•add settlement boundaries to existing settlements (those listed in SP2), or

•extend existing settlement boundaries

STRATEGIC POLICY 3 Provision of Homes and Jobs 2012 - 2031

The Borough Council will provide for 11,648 dwellings over the plan period of 2012-2031. Provision will be made for 40 hectares of employment land which consists of 30 hectares of new provision B1, B2 and B8 employment land and a continuation of 10 hectares of B1, B2 and B8 employment land.

STRATEGIC POLICY 4 Distribution of Housing Growth 2012-2031

New Strategic Allocations in Local Plan **Greenfield -** Guinevere Avenue – 100 units

STRATEGIC POLICY 8 Development Outside Settlement Boundaries

Development outside settlement boundaries will not be permitted unless it is:

- essential to the support and viability of an existing lawful business or the creation of a new business appropriate in the countryside in terms of type of operation, size and impact and supported by relevant justification for a rural location; or
- providing facilities for the use of the general public or local community close to an existing settlement which is reasonably accessible on foot, by bicycle or by public transport; or
- in accordance with a 'made' (i.e. legally in force) Neighbourhood Plan; or
- development under the Rural Exception Sites policy (see Policy 18 on Exception Sites); or otherwise appropriate in the countryside.

STRATEGIC POLICY 9 Infrastructure Delivery and Implementation

Working with partners, the Borough Council will ensure that sufficient on and off site physical, social and community infrastructure is provided to support the development identified in this Local Plan.

STRATEGIC POLICY 16 Meeting Housing Needs

Residential development in the main towns and Tier 1 settlements shall provide an appropriate mix of market housing based on the mix required in that part of the Borough, including Housing for Older People.

STRATEGIC POLICY 20 Town and Local Centres Hierarchy

Local Centres - These centres are of varying size offering a basic level of convenience shopping and service function for the immediate residential areas. No specific additional retail floorspace requirements are identified in these centres.

Main Street, Stretton

STRATEGIC POLICY 21 Managing Town and Local Centres

Local Centres

Planning permission for the provision or extension of local convenience shopping facilities in existing local centres will normally be granted provided:

- the scale of provision is to meet local needs only,
- the site is readily accessible on foot or by bicycle
- the intensification of any one use does not become detrimental to residential or other adjoining uses. and
- the proposal would, be compliant with the East Staffordshire Design Guide SPD (or any superseding document)

STRATEGIC POLICY 22 Supporting Communities Locally

To ensure that local communities have sufficient provision of community facilities the Borough Council will work with public, private and voluntary sector providers to meet demonstrable need.

STRATEGIC POLICY 23 Green Infrastructure

Major and Minor Green Infrastructure (GI) corridors throughout the Borough, identified in the East Staffordshire Green Infrastructure Study, connect locations of natural heritage, green space, biodiversity or other environmental interest.

They will be safeguarded through:

a) Not permitting development that compromises their integrity and therefore that of the overall green infrastructure framework;

b) Using developer contributions to facilitate improvements to their quality and robustness; and

c) Investing in enhancement and restoration where opportunities exist, and the creation of new resources where necessary.

Development should contribute towards the creation, enhancement or ongoing management of a series of local GI corridors linking with the Major and Minor GI corridors. In turn, these local GI corridors should be connected through green infrastructure into site-level networks and green spaces.

STRATEGIC POLICY 24 High Quality Design

Development proposals must contribute positively to the area in which they are proposed and:

- Help to create a sense of place, building on the urban, suburban and rural local character, respecting local patterns of development and the historic environment, and using heritage assets to their best advantage,
- Provide safe communities, through appropriate use of clearly defined public and private spaces, passive surveillance and active frontages
- Reinforce character and identity, through local distinctiveness.
- Enhance the landscape and protect and enhance biodiversity;
- Aid movement and accessibility by providing clear and legible connections that work with existing routes and streets, and account for pedestrians and cyclists
- Retain, enhance and expand green infrastructure assets within the development as the basis of the green infrastructure-led development.
- Present an appropriate layout for new development that integrates with the existing environment and context, including space around dwellings, public and private space and open spaces;
- Be adaptable in order to enable a change of uses where this is possible;
- Provide innovative and contemporary architecture where this is appropriate;
- Within The National Forest, reflect the character of the Forest in their design, through

street tree planting, showcasing timber in building construction where appropriate, incorporating wood fuel systems and green roofs, especially in Burton upon Trent, where this will contribute to the town being considered as the Capital of The National Forest.

- Provide well designed and integrated public art in substantial schemes in the town centres, and in other proposals where it is intended that the public have access into the site or where there is suitable public space within the site.
- Minimise the production of carbon through sustainable construction and reuse of materials where possible and promote the use of renewable energy source technology solutions where possible.

STRATEGIC POLICY 25 Historic Environment

Development proposals should protect, conserve and enhance heritage assets and their settings, taking account of their significance, as well as the distinctive character of the Borough's townscapes and landscapes. Such heritage assets may consist of undesignated and designated assets including conservation areas, listed buildings, scheduled monuments, archaeological sites, registered parks and gardens and historic landscapes which contribute to the Borough's historic environment and local distinctiveness.

STRATEGIC POLICY 26 National Forest

The Borough Council will support:

(i) The implementation of the National Forest Strategy 2014-2024

(ii) Conversion of land to woodland and other Forest related habitats and purposes where this complements existing natural and cultural heritage interests;

(iii) Enhancement of built development through related landscaping;

(iv) The Forest as an exemplar of sustainable development;

(v) The development of tourism, leisure, rural diversification and the woodland economy;

(vi) New developments that relate well to their National Forest setting

STRATEGIC POLICY 27 Climate Change, Water Body Management and Flooding

STRATEGIC POLICY 28 Renewable and Low Carbon Energy Generation

The Council will promote and encourage all technologies and types of renewable and low-carbon energy generation, appropriate to the location in the Borough.

STRATEGIC POLICY 29 Biodiversity and Geodiversity

In considering proposals for development the Council will seek to protect, maintain and enhance the biodiversity and geodiversity of the Borough.

STRATEGIC POLICY 30 Locally Significant Landscape

Within the locally significant landscape areas development will not be allowed which would adversely affect the quality, character, appearance or the setting of those areas.

Development decisions across the Borough will be informed by the relevant sections of the Landscape Character Assessment for Staffordshire or any subsequent versions, and the Council will expect applicants to demonstrate that they have taken full account of the LCA and its guidelines to produce a scheme which reflects existing landscape character and where possible seeks to enhance landscape quality.

STRATEGIC POLICY 32 Outdoor Sports and Open Space Policy

Where appropriate, the Borough Council will seek to encourage new provision and protect and enhance existing outdoor open space and sport facilities by safeguarding sites for the benefit of local communities

STRATEGIC POLICY 34 Health and Wellbeing

Health and sense of wellbeing is a key part in the delivery of sustainable development as well as improving the health of East Staffordshire Borough's communities.

Development proposals should be delivered in order to enhance health, safety and a sense of wellbeing through:

- Providing high quality design which minimises and mitigates against potential harm from risks such as noise, water and light pollution as well as land contamination;
- Development proposals that maximise the opportunity for movement, social interaction and physical activity, through green infrastructure (networks), sustainable transport routes including facilities for cycle storage, and open spaces, including where possible, community growing spaces such as allotments and community orchards;
- Development proposals that take account of the need to create socially vibrant and connected communities

STRATEGIC POLICY 35 Accessibility and Sustainable Transport

The Council is committed to developing a well-integrated community connected by a sustainable transport system which connects people to jobs, services and community facilities.

DETAILED POLICY 5 Protecting the Historic Environment: All Heritage Assets, Listed Buildings and Conservation Areas and Archaeology

The significance of the Borough's historic environment and heritage assets (designated and undesignated) will be protected and enhanced where new development proposals will be expected to make a positive contribution to the fabric and integrity of existing buildings, conservation areas or other non-designated areas where there is distinctive character, strategic views or a sense of place.

All heritage assets

New development proposals within the historic environment such as within conservation areas or which fixes or adjoins a listed building must respect the context of the character and appearance of such heritage assets in terms of using sound design principles which are stipulated in the Design SPD. The design of new development must be informed by the context of its surroundings and take account of the local character through the Historic Environment Record and/or other relevant sources of information/evidence base.

DETAILED POLICY 6 Protecting the Historic Environment: Other Heritage Assets Non-designated heritage assets

Should planning permission be granted which includes the loss of an undesignated heritage asset an appropriate level of recording should take place prior to, and/or during, the commencement of works.

Canals

Development Proposals should take account of the historic significance of canals and its setting. New development alongside the Trent and Mersey Canal, including any brownfield sites should interact and interrelate with each other and utilise appropriate high quality design. Historic fabric and heritage assets such as structures that are related to the canal should be conserved.

DETAILED POLICY 10 Blue Infrastructure and water recreation

Proposals for recreational and tourist development on the boroughs river, canal or lake areas to improve public access and for suitable water sports, including fishing, swimming, rowing and canoeing, will be encouraged provided that they do not adversely affect water quality, carrying capacity of the watercourse, amenity, visual quality, navigation or value as a wildlife habitat of a watercourse, associated wetlands and surrounding environment.

Developments should be integrated into the existing footpath, cycleway and public transport network and highway access and parking issues should be satisfactorily resolved.

APPENDIX IV Local Heritage Assets List

- Stretton War Memorial
- Stretton Methodist Chapel
- Finger Signpost at Junction of Claymills Road. Dovecliff Road and Church Road
- Crossing Cottage, Main Street
- No's 50-60 Main Street
- No's 12-20 Main Street
- No's 19-25 Main Street
- No's 37-53 Main Street
- No's 30-48 Main Street
- The Beeches, 1 and 2 Beech Lane
- Fair View, 3 and 4 Beech Lane
- Kenley Cottage, 5 and 6 Beech Lane
- Oxted Cottage, 7 and 8 Beech Lane
- Weston Cottage, 9 and 10 Beech Lane
- Clifton Cottage, 11 and 12 Beech Lane
- No's 13-15 Beech Lane
- No's 51-80 Beech Lane (including the Old Bakery)
- The Anglesey Arms Public House
- No's 11 14 The Green
- No's 21- 27 The Green
- No's 2-9 Bridge Street
- The Old School House, 1 Church Road
- Church Farm, Church Road inc Stable Block partly owned with Clayesmore
- The White House, Church Road
- No's 83, 85 and 89 Church Road
- No's 92-94 Church Road (former Hall Green Farm)
- 25 Hillfield Lane (former police house)

Appendix V Parish Walks

Walk 1Copyright © Eric Harlow 2012

Starting point: - Car park situated on The Green.

On leaving the car park turn right.

Continue forward to the "T" junction and turn left onto Bridge Street.

Proceed along Bridge Street to Station Walk passing Bridgeside on the left along the way. Pass through the gate and continue along the firm path between the avenue of trees to the gate at the end of the path.

Once through the gate cross over the road (Main Street). (Beware of fast moving traffic.) Turn left and after a short distance turn right into Beech Lane.

Continue along the pavement before eventually passing under the A38 By-pass and in A short distance you will reach Stretton Social Club on the left.

Continue to the footpath on the left a short distance after the road leading to the Industrial Estate.

Follow the footpath as it makes its way alongside the Trent & Mersey Canal on the right and the very active Industrial Estate on the left.

At the end of the path turn left (Hillfield Lane) and proceed to the island.

Cross over the road (beware of traffic) and continue forward and follow on the pavement to the crossroads, (St Mary's Church on the right).

Turn left (Main Street) and walk the short distance to the crossing. Cross over the road and turn left and continue to the corner and turn right.

Continue the short distance to the car park and the end of the walk.

Distance: - 1 ¹/₂ miles (approx.)

Suitable for all ages and abilities. Wheelchair friendly.

Walk 2 Copyright © Eric Harlow 2013

Starting point: - Car park situated on The Green.

On leaving the car park turn right and continue the short distance to the road junction.

Turn right onto Bridge Street and continue on the footpath to the crossroads.

Turn right and walk the short distance to the crossing. Cross over to the opposite footpath and then turn left and almost immediately turn right into Hillfield Lane.

Continue forward and on reaching Hillfield House (on the right) cross over to the opposite footpath (beware of traffic) and continue along Hillfield Lane.

Ignoring the road on the left (Fareham Road) continues forward and eventually cross over the A38.

Once over the A38 and next to the entrance to the RSPCA take the footpath on the left (sign posted Cycle Route 54).

Continue to follow this footpath to its end and then climb the steps and then the short distance to the Clay Mills flyover.

Turn left and in a short distance cross over the two slip roads (be very careful of fast moving traffic). Continue along the footpath as it once more crosses over the A38 to the road junction on the left (Clay Mills Road).

Turn left and continue forward and up a slight incline and then as the path levels out continue to the 2^{nd} turning on the left (Church Road).

Cross over the road (beware of turning traffic) and proceed along Dovecliffe Road.

(You will need to cross to the opposite footpath twice along this road so be careful when doing so. Also whilst on this road Dovecliffe Hall commands a stunning position across the fields to the right and then a short distance further on and on the left is the Blue Cross Rescue Centre.)

Once passed the Rescue Centre and after about 150yards you will pass the sign for Rolleston on Dove. Continue forward passed the residential properties and the public footpath sign to a display board (showing the layout of Rolleston on Dove railway station before its closure) and a swing gate leading to the Jinny Nature Trail.

Pass through the gate and continue to follow the well-worn path as it makes its way along the route of the original Burton to Tutbury railway line.

After about 400yards leave the trail via the steep steps on the right up to the cultivated field. Follow the footpath across the field to the hedge, and turn left. Keeping the hedge on the right continue to the style at the far end of the field. Once over the style continue forward to the metal gate and on to the farm track ahead and continue to the road (Craythorne Road) passing Craythorne Farm Shop on the way. Turn left and follow this road for about ½ mile to its junction with Bitham Lane on the right and Bridge Street on the left. Turn left and continue to the 2nd road on the right (The Green) and follow this road the short distance to the car park.

Distance 3miles (approx.)

Route can be followed using Ordnance Survey Explorer Map 245 The National Forest. Suitable for most abilities, but with one style and a set of steep steps to negotiate.

Starting Point: - Car park situated on The Green

On leaving the car park cross over the road to the opposite footpath and turn left and continue to the junction and turn right onto Main Street.

Continue along Main Street passing the Methodist Chapel on the right and then the entrance to the Co-Op supermarket before eventually reaching Princess Way.

Continue along Princess Way and pass under the A38 and in a short distance cross over the canal.

Immediately over the canal take the steps on the right down to the towpath of the Trent & Mersey Canal.

Turn right and pass under the bridge and continue to follow the towpath and pass under 3 further bridges. A few yards short of the next bridge (No28) leave the towpath via the steps on the right and at the top turn left.

Continue along the footpath and cross over the 2slip roads (leading down to the A38 South-bound, but beware of fast moving traffic from the right) and proceed to the junction on the left (Clay Mills Road).

Turn left onto Clay Mills Road and proceed up the incline and continue to follow the footpath to the junction with Church Road passing Shrewsbury Road on the left on the way.

Cross the road to the opposite footpath (beware of traffic) and continue along Dovecliffe Road.

Prior to the next road on the left (Dovecliffe Crescent) cross over Dovecliffe Road to the opposite footpath and continue forward.

Continue along Dovecliffe Road passing Dovecliffe Hall across the field on the right and then a little further on the Blue Cross Horse Centre over to the left.

A short distance past the Blue Cross Centre and close to the Rolleston-on-Dove sign cross to the opposite footpath and continue forward.

After about 400yards and passing residential properties and the Public Footpath sign on the left (beyond the hedgerow over to the right is Rolleston Cricket Club) pass through the swing gate adjacent to the display board a onto the Jinny Nature Trail.

Continue along this Nature Trail for a little over ³/₄ mile to its end at Stretton.

(Whilst on the Nature Trail observe the pillars that supported the footbridge over the rail line and enjoy the wildlife and take a rest on the seats along the way.)

Once past the pond continue along the path to the left and up the slope to the swing gate.

Pass through the gate and continue forward along Bridge Street to its junction with The Green (2nd road on the right) crossing over Lancelot Drive on the way.

Cross the road onto The Green and continue the short distance to the car park and the end of the walk.

Distance 3.6miles (approx.).

Suitable for most abilities but not for wheelchairs.

The route can be followed using Ordnance Survey Explorer Map245

Walk 4 Copyright© Eric Harlow 2013

Starting Point – Car park situated on The Green.

On leaving the car park cross the road and turn right and continue (ignore the road on the left to The Anglesey Arms) to the "T" junction.

Turn left and continue on the footpath to enter Bitham Lane passing Bridgeside and the entrance to Station Walk on the way.

Continue along Bitham Lane to the public footpath "Bitham Clay Pit" on the left after first passing Bitham Lane Community Park and crossing over Britannia Drive.

Turn left and proceed along the footpath to the open land that is a Nature & Conservation Reserve and then onto the Recreation Ground on the left.

Follow the path around to the right and pass through the metal gate and continue the short distance to St Luke's Road.

Turn left and continue along the footpath to the "T" junction (Harper Avenue) crossing over St Mark's, St Jude's and St Chad's roads on the way.

Turn right and proceed along Harper Avenue to junction with Horninglow Road North.

Turn left and continue to follow the footpath and eventually pass under the bridge carrying the A38 By-Pass and then over the bridge spanning the Trent & Mersey Canal.

Immediately after crossing the bridge turn sharp left and follow the path down to the canal towpath and turn right.

At this point the route may be along the towpath or the Kingfisher Trail that runs parallel to the towpath. (The Trail would be most suitable for wheelchairs.)

Continue along either route, but if on the Trail, at its end turn left onto the towpath and then turn right and continue to the bridge.

Wheelchair users.

Pass under the bridge and immediately turn right and proceed up the slope to the footpath and turn right onto Princess Way.

Continue along the footpath and eventually reach Main Street and continue to the controlled crossing.

Once over the crossing turn right and continue on the footpath to junction with The Green.

Turn left, cross the road and continue the short distance to the car park.

Non-wheelchair.

Pass under the bridge and continue along the towpath to the steps just before Bridge 28 passing "The Mill House Pub" along the way.

Leave the towpath via the steps and once at the footpath turn left and cross over the canal and join the tarmaced path on the left.

Proceed to descend the steps and continue to follow the footpath alongside Cycle Route 54 to its end at Hillfield Lane.

Turn right and continue to the cross roads crossing the A38 By-pass and Fairham Road.

Cross the road towards the Hair Salon and onto the controlled crossing.

Once over the crossing turn left and continue around the side of the Veterinary Surgery towards the car park.

Distance – Wheelchair route 2.8mile (approx.)

Distance –Non-wheelchair route 4miles (approx.). This route is not suitable for wheelchairs due to steps and condition of towpath.

Refreshments are available at:-

The Mill House Pub.

Simply "B" café situated in the precinct adjacent to the crossing control in Main Street during opening hours 8.30am to 4.30pm Monday to Saturday.

The route can be followed using Ordnance Survey Explorer Map245

Walk 5

Walk around the perimeter of the Jubilee Playing Fields (Hillfield) – could incorporate part of the towpath running adjacent to the field.

Appendix VI

Outdoor Sports, Recreational Facilities and Open Space Land Ownership

1	Bitham Lane Community Park	Stretton Parish Council
2	Stretton Bowling Greens	Stretton Parish Council
3	Stretton Allotments	Stretton Parish Council
4	Station Walk	Stretton Parish Council
5	Jinny Nature Trail	Stretton Parish Council
6	The Green	Stretton Parish Council
7	The Millennium Memorial Garden	Stretton Parish Council
8	Stretton Woodland	Stretton Parish Council
9	Jubilee Playing Field (Hillfield)	Stretton Parish Council
10	Land at Beech Lane	Stretton Parish Council
11	Meadow Lane Football Pitch	East Staffordshire Borough Council
12	Fishing Lake	East Staffordshire Borough Council
13	The Anglesey Arms Bowling Green	The Anglesey Arms – Stonegate Pub Company
14	St Mary's Churchyard and Field	St Mary's PCC
15	William Shrewsbury Primary School Field	The Burton Cooperative Learning Trust
16	Stretton Claypits	East Staffordshire Borough Council
17	Fountains Primary School Field	The Burton Cooperative Learning Trust
18	Bitham Court Playarea	East Staffordshire Borough Council
19	Fountains High School Field	The Burton Cooperative Learning Trust
20	De Ferrers Academy School Field	The de Ferrers Academy - Leasehold
21	Open Space adjacent to Britannia Drive Estate and A38	East Staffordshire Borough Council

Appendix VII

Bibliography

East Staffordshire Biodiversity Opportunity Mapping, Staffordshire Wildlife Trust, April 2013 http://www.eaststaffsbc.gov.uk/Planning/PlanningPolicy/Documents/EvidenceBase/Enviro nment/EastStaffsBiodiversityOpportunityMapping.pdf

East Staffordshire Local Plan, July 2006 - Saved Policies <u>http://www.eaststaffsbc.gov.uk/Planning/PlanningPolicy/LocalPlanCoreStrategy/Pages/Ado</u> <u>ptedLocalPlan.aspx</u>

East Staffordshire Submission Local Plan 2012-2031, 2013 http://www.eaststaffsbc.gov.uk/Planning/PlanningPolicy/LocalPlanCoreStrategy/Pages/Sub missionLocalPlan.aspx

Historic Environment Asssessment : East Staffordshire www.staffordshire.gov.uk/Historic-Environment-Assessments.aspx

National Character Areas, Natural England, 2012 http://www.naturalengland.org.uk/publications/nca/default.aspx 68 Needwood and South Derbyshire Claylands http://publications.naturalengland.org.uk/publication/4492587?category=587130 69 Trent Valley Washlands http://publications.naturalengland.org.uk/publication/5447860266991616?cate gory=587130

National Heritage List for England, English Heritage <u>http://www.english-heritage.org.uk/professional/protection/process/national-heritage-list-for-england/</u>

National Planning Policy Framework, Department for Communities and Local Government, March

2012 <u>https://www.gov.uk/government/uploads/system/uploads/attachment_data/file/607</u> 7/2116950.pdf

Staffordshire Historic Environment Record www.staffordshire.gov.uk/Historic-Environment-Record

Staffordshire Extensive Urban Survey: Burton on Trent Historic Character Assessment <u>www.staffordshire.gov.uk/Extensive-Urban-Survey</u>

Staffordshire Biodiversity Action Plan http://www.sbap.org.uk/

Staffordshire Ecological Record http://www.staffs-ecology.org.uk/html2010/index.php5?title=Main Page Staffordshire Local Transport Plan 3 (LTP3), 2011

<u>http://www.staffordshire.gov.uk/transport/transportplanning/localtransportplan/home.asp</u> \underline{x}

Strategic Flood Risk Assessment Level 1 and 2, Haskoning UK Ltd for East Staffordshire Borough Council, 2008

Strategic Flood Risk Assessment Update, WSP for East Staffordshire Borough Council, 2013 http://www.eaststaffsbc.gov.uk/Planning/PlanningPolicy/LocalPlanEvidenceBase/Pages/Environment.aspx

Stretton Neighbourhood Plan, Business Survey, Stretton Parish Council 2013 http://www.strettonplan.com/Business%20Survey.html

Stretton Neighbourhood Plan Business Survey Results, Stretton Parish Council, April 2013 <u>http://www.strettonplan.com/Business%20Survey.html</u>

Stretton Neighbourhood Plan, Issues and Options Consultation Report, Stretton Parish Council, 2014

http://www.strettonplan.com/index.html

Stretton Neighbourhood Plan Launch Event Comments, Stretton Parish Council, November 2012

http://www.strettonplan.com/index.html

2011 Census, The Office for National Statistics http://www.ons.gov.uk/ons/guide-method/census/2011/index.html

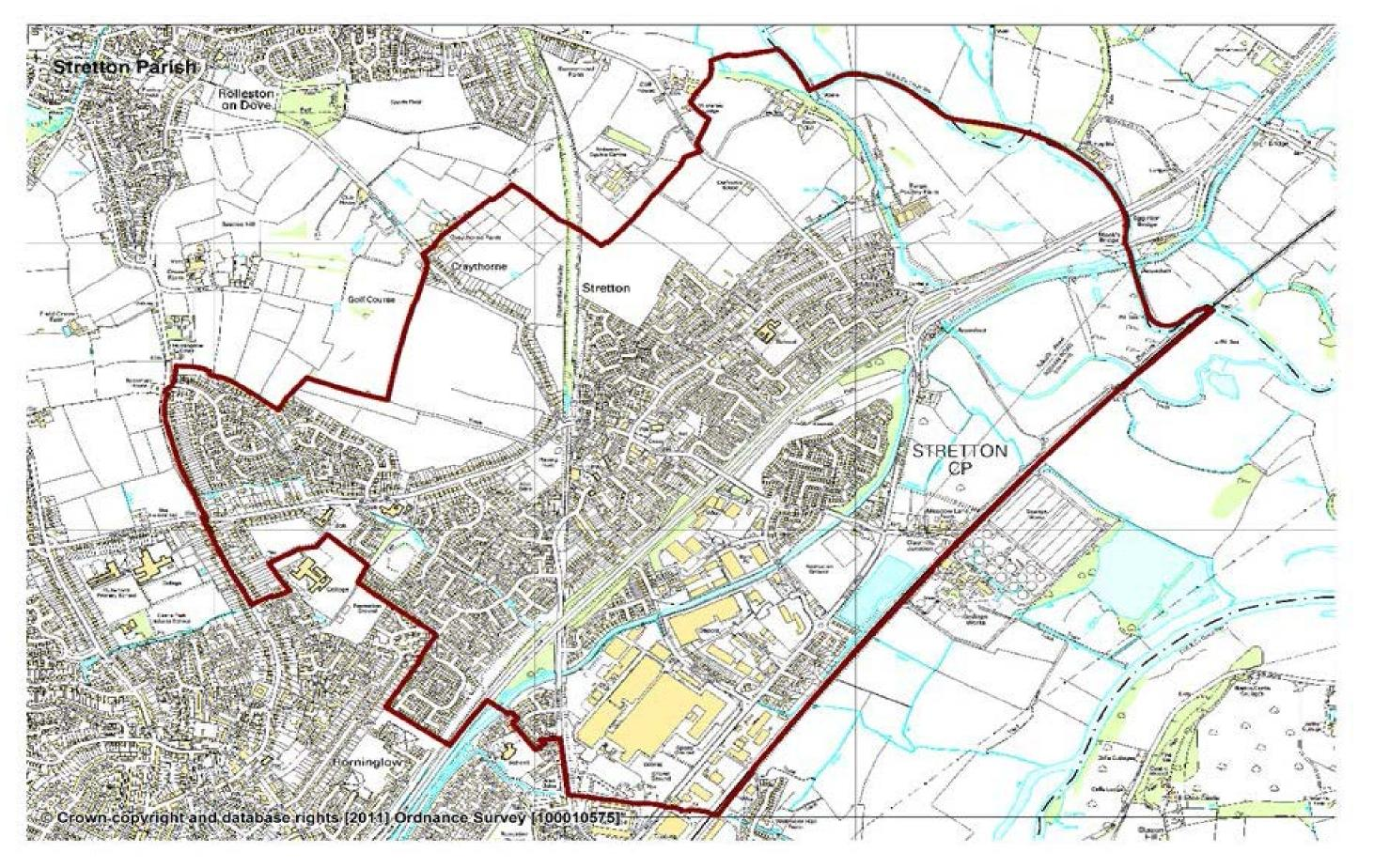
Appendix VIII

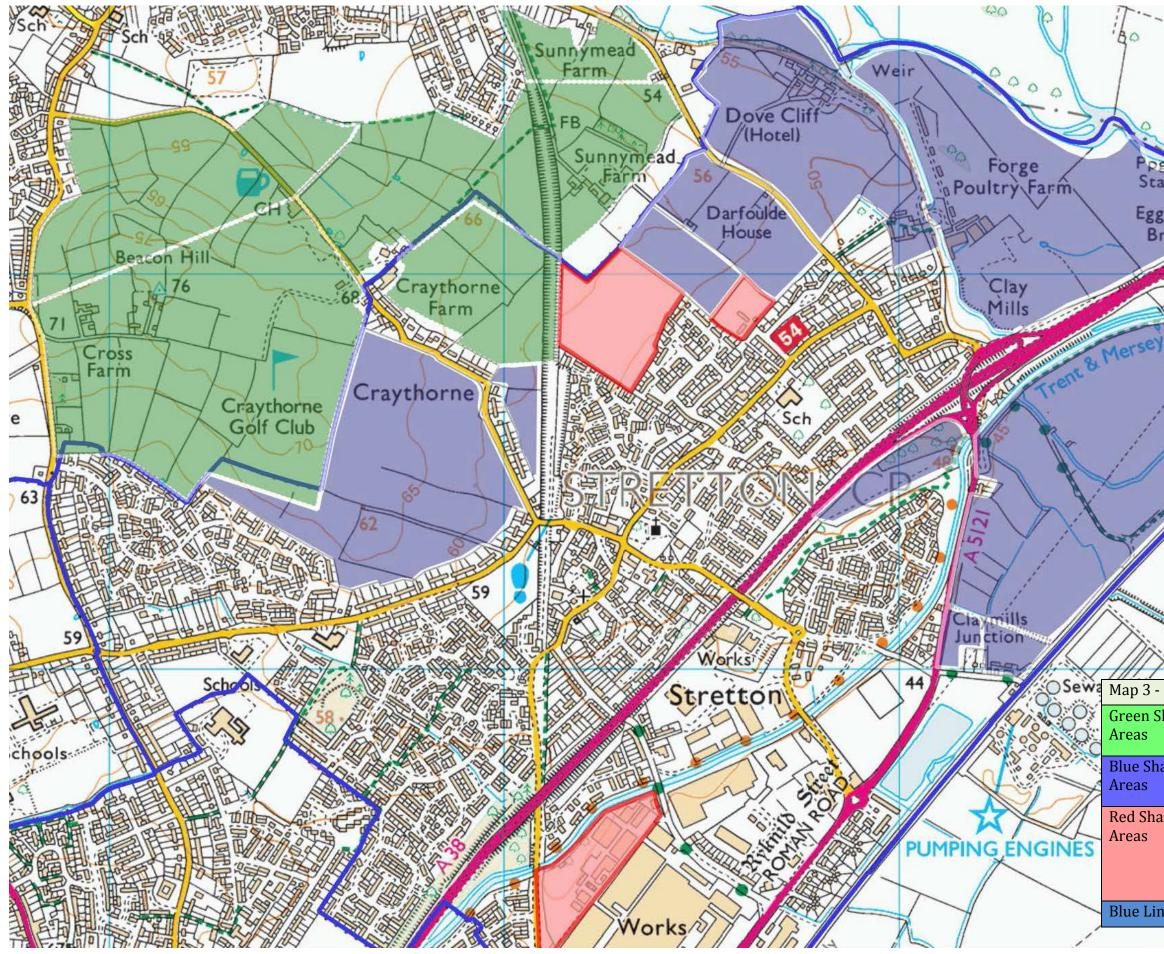
Larger Scale Maps

- Map 1 Formal Designation Area for Stretton Neighbourhood Plan
- Map 2 Location and Boundary of Stretton Parish
- Map 3 Areas of Identified Protected Open Space in Stretton Neighbourhood Plan
- Map 4 Historic Environment Character Zones
- Map 5 Identified Wildlife Corridors and Stepping Stones
- Map 6 Strategic Flood Risk Assessment 2008, Level 1, Burton-upon-Trent
- Map 7 Strategic Flood Risk Assessment 2008, Level 1, Rolleston on Dove
- Map 8 Staffordshire Historic Environmental Record
- Map 9 Built Heritage, Statutorily Listed Heritage Assets
- Map 10 Stretton Parish Walks
- Map 11 Outdoor Sports, Recreation Facilities and Open Space

Map 1 – Formal Designation Area for Stretton Neighbourhood Plan

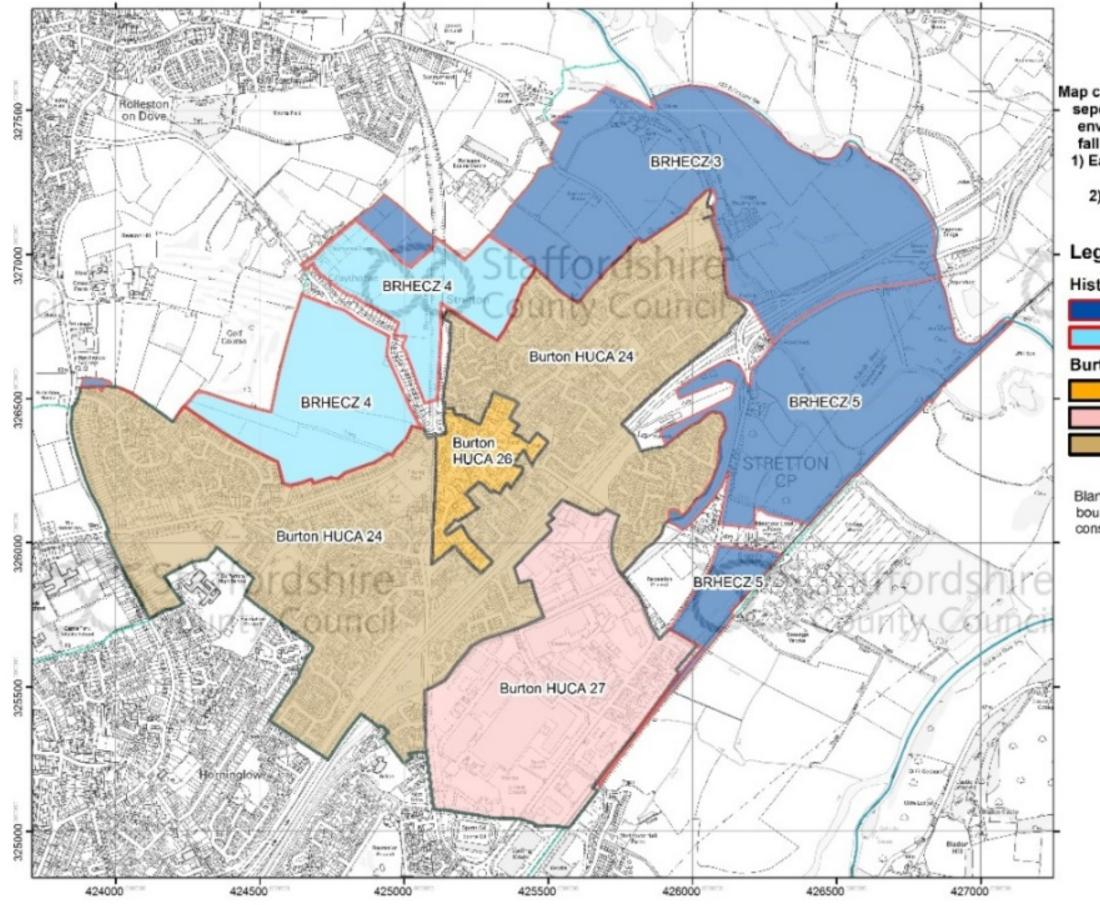
Map 2 – Location and Boundary of Stretton Parish





	Rotnerwood	
E.		
27		
LAT		
(A)	High Bridge	
	EA BE	
ginton ridge		
Canal	Aqueduct	
1.1	Ppg Sta (dis)	
	a ws ee a	
08-		
Î		
1		
A CONTRACTOR OF THE OWNER OWNER OF THE OWNER OWN		
in the		
Key		
haded	ESBC Local Plan Policy	
	Identified Green Gaps	
aded	Stretton Neighbourhood Plan identified areas	
ıded	Approved Development Sites S1 – Guinevere Avenue	
	S2 – St Marys Drive	
	S3 – Canal Side Development (former Pirelli land)	
ne	Parish Boundary	
Castle		

60



Staffordshire Historic Environment Record

Map comprises the overarching results of two - seperate projects considering the historic environment of East Staffordshire which fall within Stretton Neighbourhood Plan: 1) East Staffordshire Historic Environment Assessment (HECZs) 2) Burton upon Trent Extensive Urban Survey (EUS)

Legend

Historic Enviornment Character Zones

- Heritage Assets of high sensitivity
- Heritage Assets of moderate significance

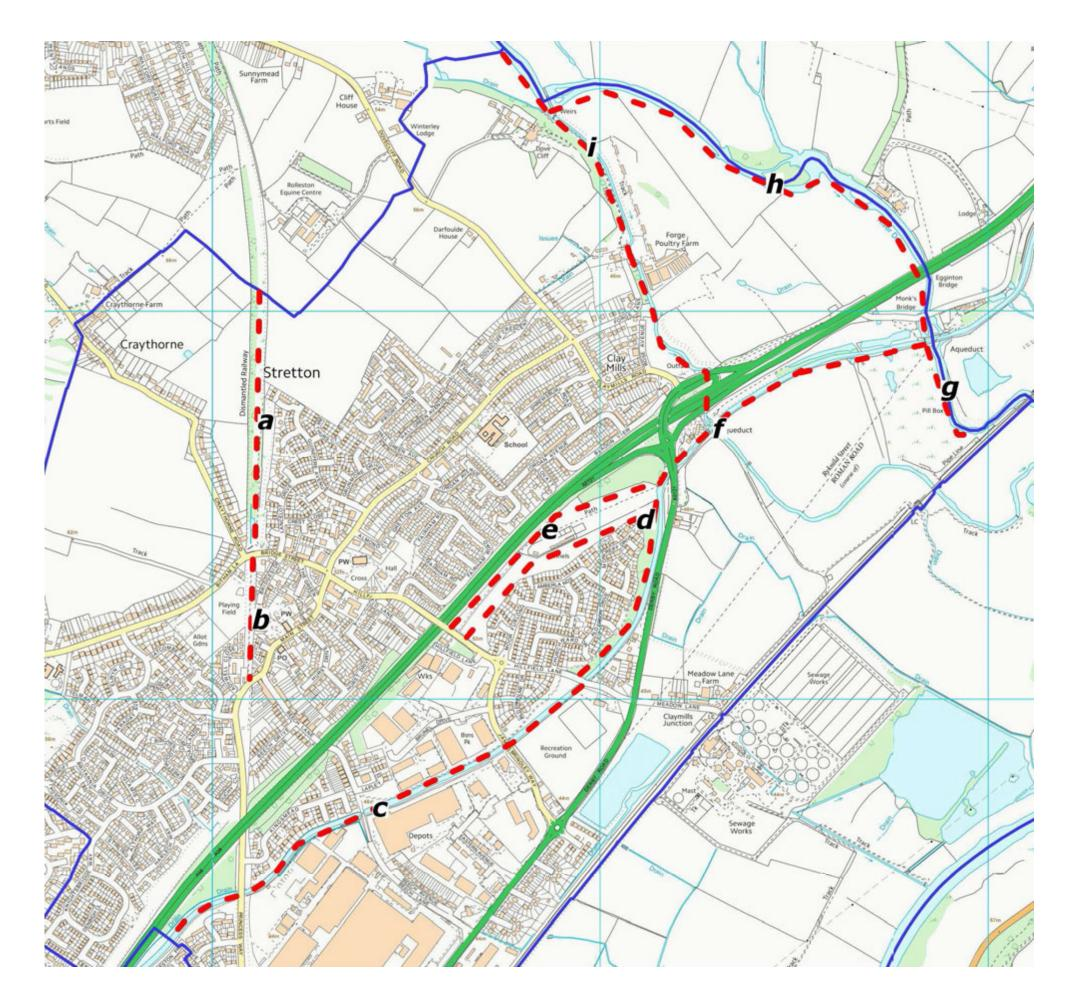
Burton EUS (HUCAs)

- Stretton historic core
- Stretton 20th century industry
- Stretton 20th century suburbs

Blank areas within the Parish lie outside of the boundaries of the two projects, but should be considered to principally form part of the 20th century development and be of low heritage potential.

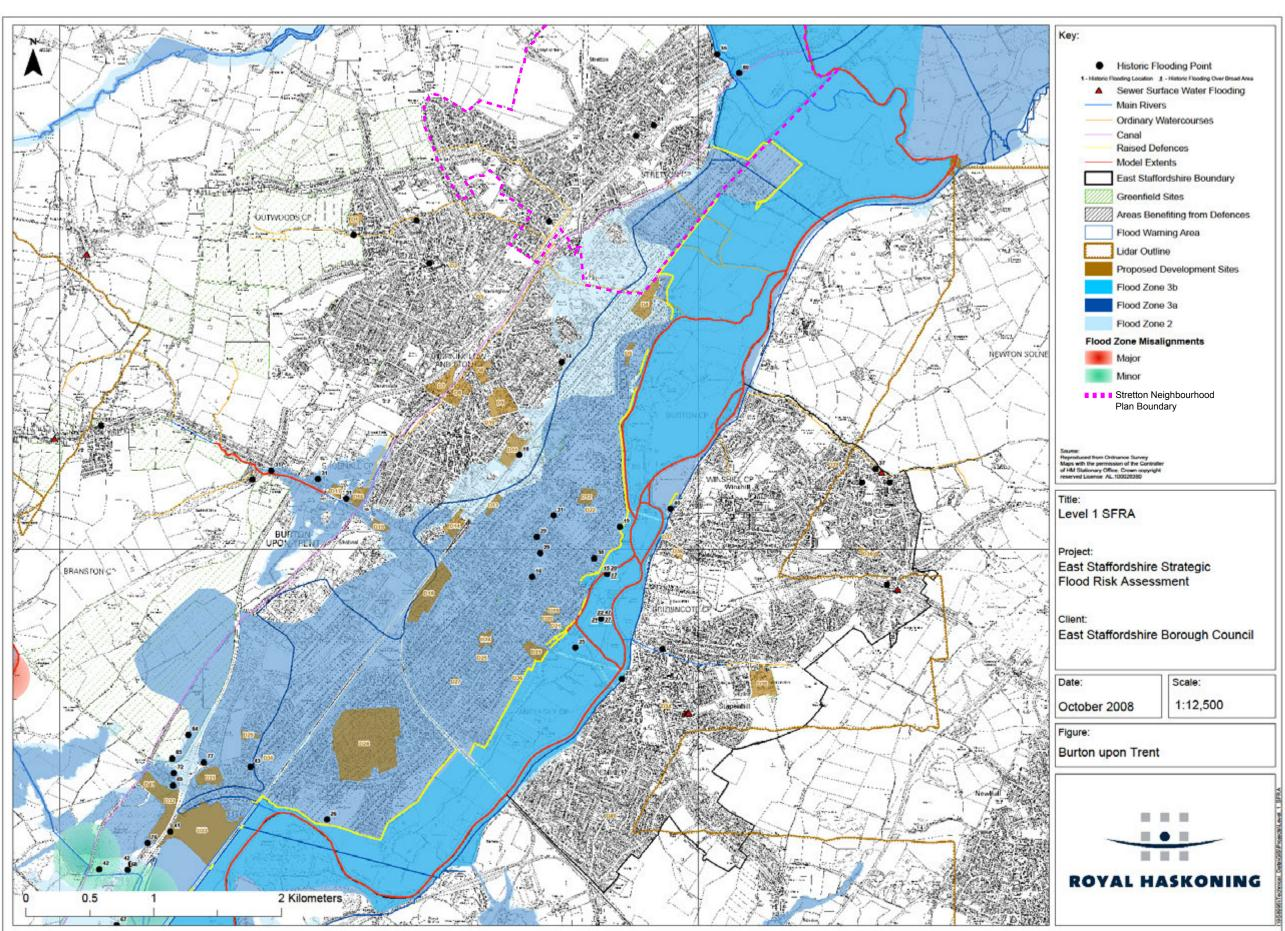
0 95 190	Meters 380	570	760
* 7		ordshire ty Counci	
© Crown copyrt All rights resen Licence Numbr You are not per distribute or sei in any form'	ight and datab ved. er 100019422. mitted to copy	ase right, 20 /, sub-license	12
For Ref	erence	Use O	nly
Scale: 1:11,5	00 D	ate: 2014	

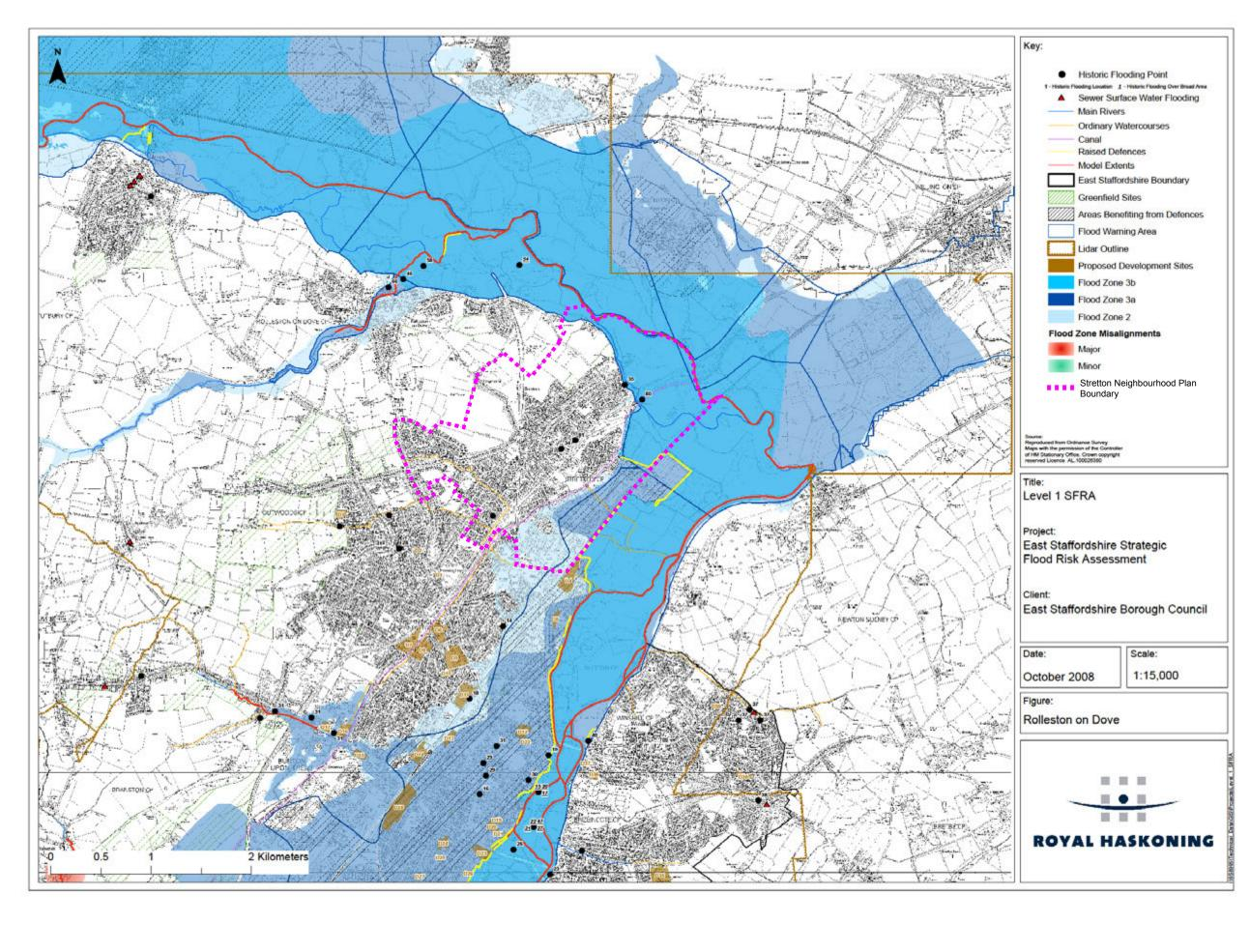
Map 5 – Identified Wildlife Corridors and Stepping Stones



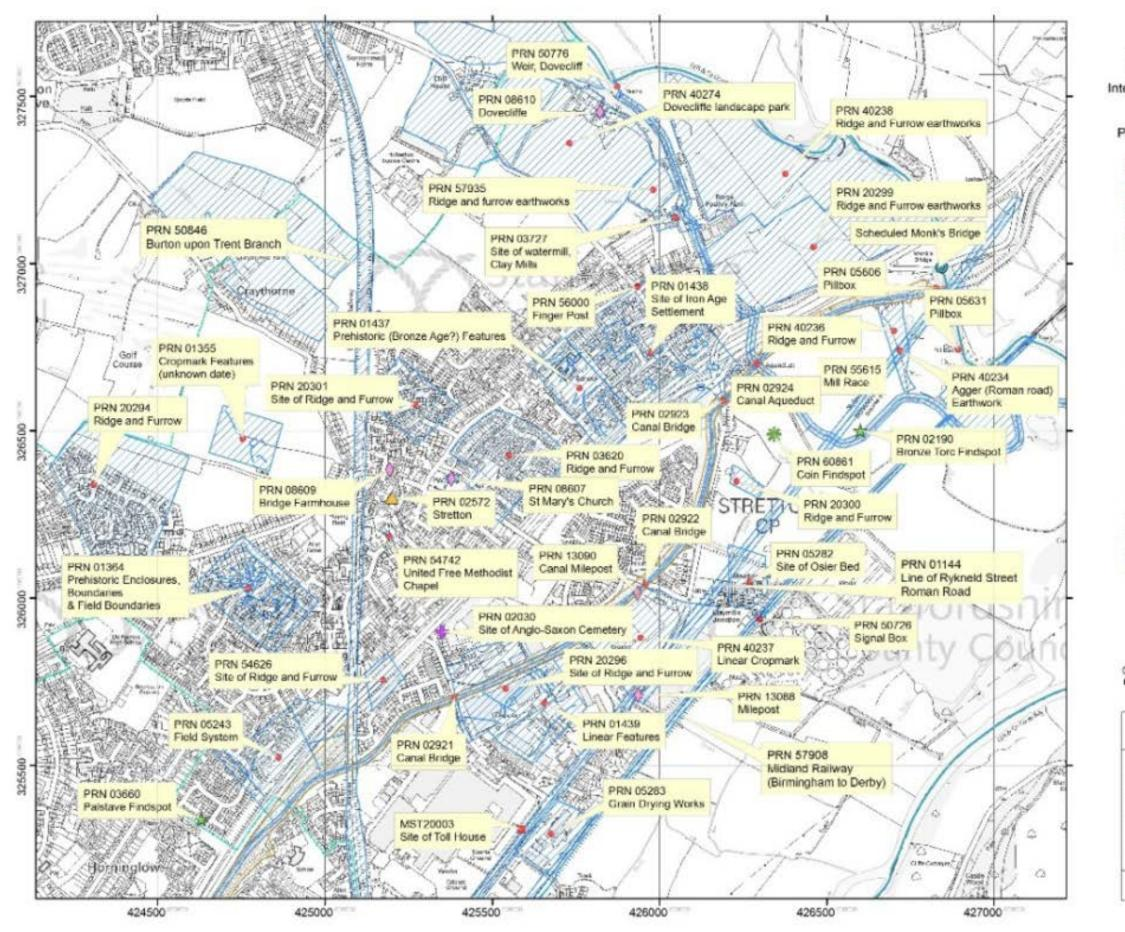
<u>Key to Map 5</u>

	Jinny Nature Trail
)	Station Walk
	Trent & Mersey Canal
	Woodland Walk including Trent &
	Mersey Canal
	RSPCA field and access
	Trent & Mersey Canal
	The River Dove – Monks Bridge
l	The River Dove
	The River Dove outfall stream





Map 7 – Strategic Flood Risk Assessment 2008, Level 1, Rolleston on Dove



ш

122

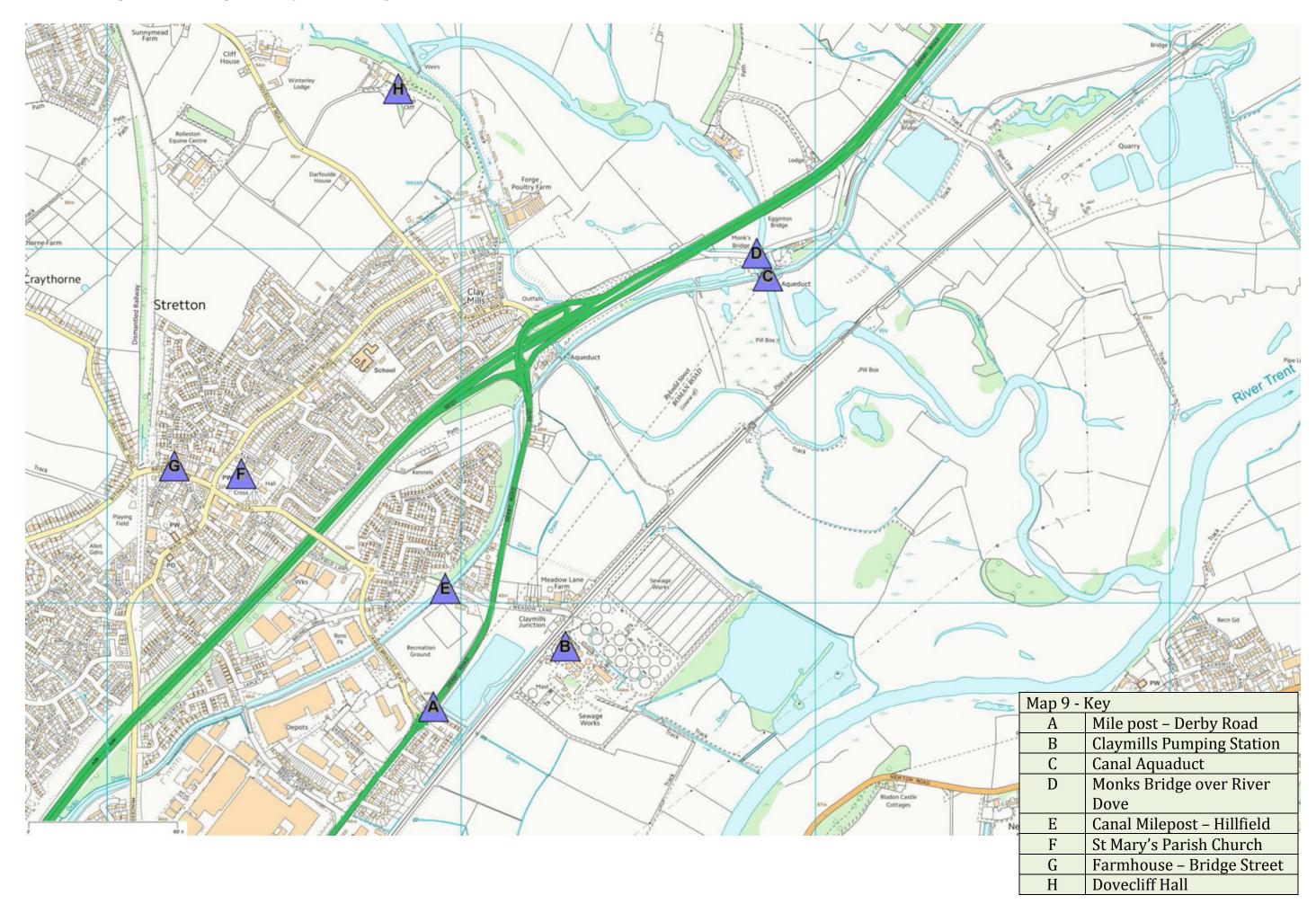
Staffordshire Historic Environment Record

Interests Recorded on the Staffordshire Historic Environment Record

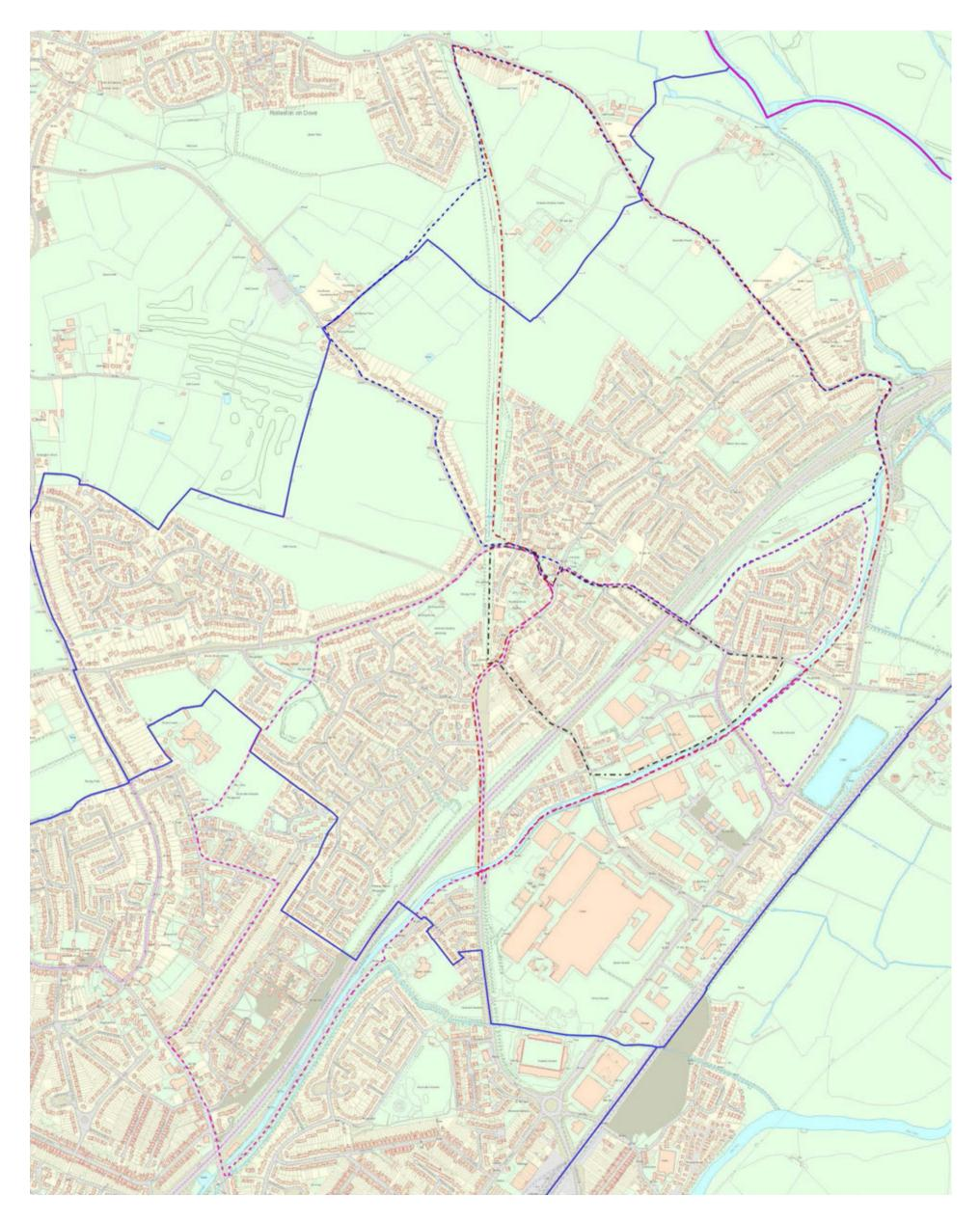
Please see pdf HER report for detail

	Scheduled Monuments
	Registered Battlefields
3	Registered Parks and Gardens
2	Conservation Anons
2	Monuments, Buildings and Structures (Polygons)
-	Monuments (Cropmarka, Earthworks and Linear Features)
	Monuments, Buildings and Structures (Points)
	Monument (Location Uncertain)
	Monument (Extent Undefined)
•	Listed Buildings
•	Delisted Buildings
	Locally Listed Buildings
1	Deer Parks
r	Findspots
ŧ	Findspots (Portable Antiquities Scheme)
1	Placename or Settlement
	Civil Parish Boundaries
	District Boundaries
	HER Consultation Area

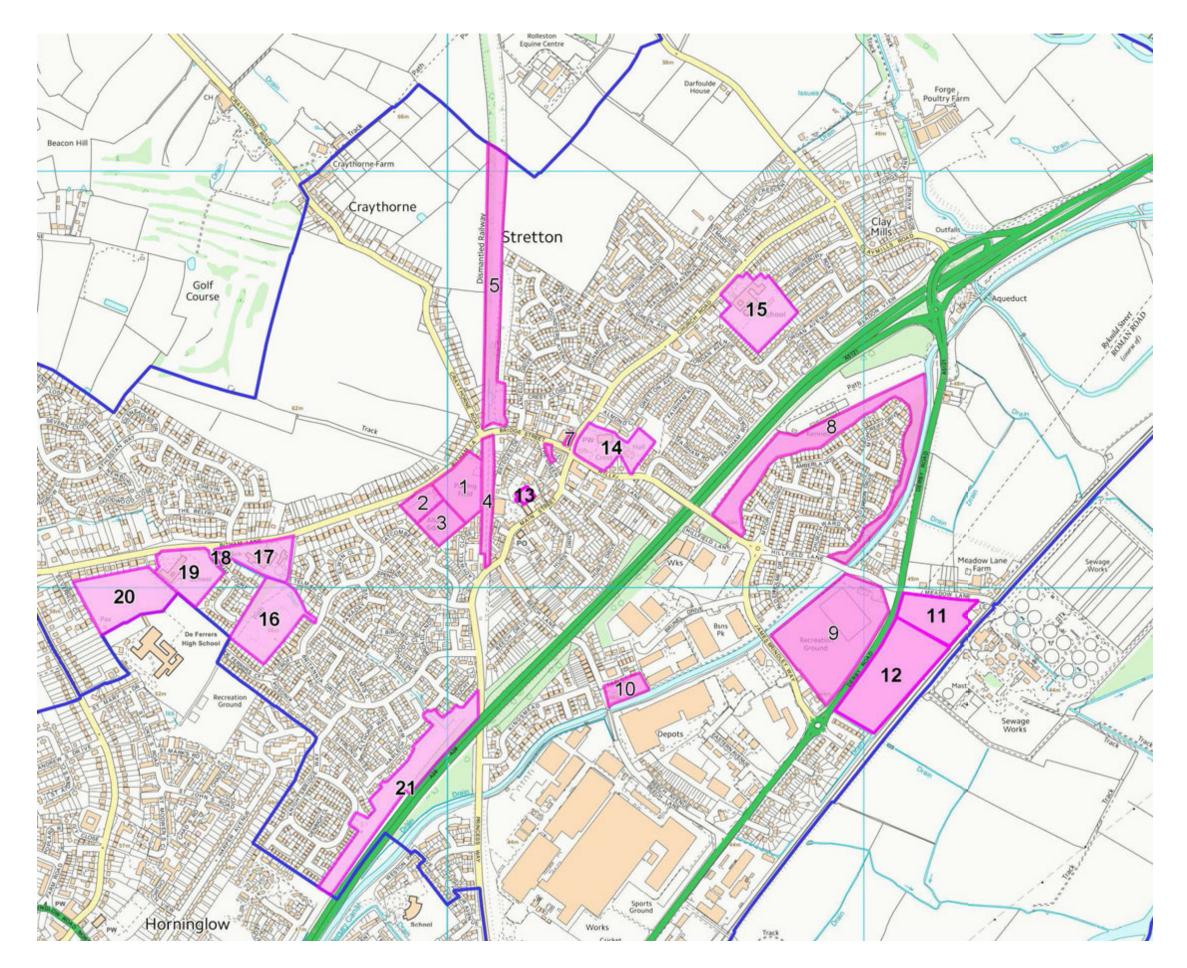




Map 10 – Stretton Parish Walks



Map 11 – Outdoor Sports, Recreation Facilities and Open Space



<u>Key to Map 11</u>

1	Bitham Lane Community Park
2	Stretton Bowling Greens
3	Stretton Allotments
4	Station Walk
5	Jinny Nature Trail
6	The Green
7	The Millennium Memorial Garden
8	Stretton Woodland
9	Jubilee Playing Field (Hillfield)
10	Land at Beech Lane
11	Meadow Lane Football Pitch
12	Fishing Lake
13	The Anglesey Arms Bowling Green
14	St Mary's Churchyard and Field
15	William Shrewsbury Primary School Field
16	Stretton Claypits
17	Fountains Primary School Field
18	Bitham Court Playarea
19	Fountains High School Field
20	De Ferrers Academy School Field
21	Open Space adjacent to Britannia Drive Estate and A38